

More from trees









We believe
Merseyside and
North Cheshire can
become one of the
best places in the
country to live.



But it won't be easy.

The area faces challenges - health inequalities, economic deprivation, climate change and more.



However by working together, we know we can make it.

For 20 years we've shown that community forestry can create a healthier, more prosperous society.

This is our Forest Plan to build on that success and achieve even more.


We invite you to be part of it.

An introduction to The Mersey Forest

Our story so far...



Since 1991, our partnership has planted over 9 million trees in Merseyside and North Cheshire - transforming the landscape to improve people's lives and support the economy



Attracting investment

Through large-scale tree planting, we're making the local area a more attractive place for businesses to invest and skilled workers to live.

Boosting health

We improve health by engaging people with the great outdoors and planting thousands of street trees to create more pleasant, walkable neighbourhoods.

Getting the most from woods

By sustainably managing existing woodlands, we help flora and fauna to thrive, as well as creating timber products, jobs, and fantastic locations for recreation.



We've achieved three times more tree planting than the England average ²

1370 km²

The total area of The Mersey Forest

65% of people say their environment has improved thanks to our work³ **Formby** Warrington Liverpool **Northwich** Chester

The community at our heart

1.7 million people live in The Mersey Forest area and we support them to get involved in creating, improving and enjoying their woodlands. We work with local communities, not just for them.

Who is in The Mersey Forest Partnership?


Our partnership is made up of seven local authorities, Natural England, the Forestry Commission, the Environment Agency, landowners, businesses and local communities. The partnership is coordinated by a dedicated Forest Team.

How did it all begin?

In the early 1990s, 12 areas of England were chosen by government to be the focus of long-term tree planting programmes to improve their environment and benefit local communities. The largest of these designated "Community Forests" was named The Mersey Forest.

Two thirds of people visit their local woods 4

Value for money



About this Plan



The Mersey Forest Plan is a long term and strategic guide to the work of The Mersey Forest team and partners.

It won't be delivered overnight, but it has been agreed by partners, who are committed to implementing its policies to achieve 'more from trees'. Its delivery is overseen by a steering group. Throughout the Plan, the term "we" refers to the team and partners.

It is a locally developed Plan which is approved by government, and has been co-created with partners and through consultation (with over 1,600 responses)⁶. It will be refreshed every ten years, with any minor amendments made to the online version (at merseyforest.org.uk/plan). It is accompanied by a Delivery Plan⁷ which sets out monitoring and shorter-term activities, covers a five year period and is reviewed annually. This allows consideration to be given to resource availability at the time.

The Plan has 20 overarching policies (under the headings Who, What, How and Why) and spatial policies (under the heading Where). Case studies highlight some of the major achievements to date.

Policy context

Achieving the 'more from trees' vision will provide many benefits. This makes it highly relevant to evolving legislative and policy contexts. At the national level, key links are with the Government's Forestry and Woodlands Policy Statement⁸ and the National Planning Policy Framework⁹. It is relevant to policies relating to forestry, landscape, natural environment, climate change, flooding, planning, sustainable development, green infrastructure, ecosystem services, and localism.

The Plan incorporates the concept of green infrastructure, or "our life support system – the network of natural environmental components and green and blue spaces that lie within and between our cities, towns and villages, which provide multiple social, economic and environmental benefits" 10. Trees and woodlands are an important component of this.

Uses of the Plan by the team and partners

- To guide their work to achieve the 'more from trees' vision
- · To develop funding bids for activity
- To demonstrate the importance of trees and woodlands to different agendas and partners
- To guide cross boundary working, in relation to local authorities' duty to cooperate¹¹
- To contribute to planning in the local area it can be a material consideration (under the National Planning Policy Framework) and support the development control process
- To guide delivery of actions relating to trees and woodlands (or the functions that they provide) within Green Infrastructure Frameworks, Strategies and Plans.

Our vision is to get 'more from trees' to help make Merseyside and North Cheshire one of the best places in the country to live.



We will work with partners, communities and landowners across rural and urban areas, to plant trees and woodlands, improve their management, and complement other habitats. This will increase woodland cover to 20% of the area. We will revitalise a woodland culture, and bring economic and social benefits through our transformed environment.

Policies

Who

- 1. Partnership working 14
- 2. Empowering communities 16
- 3. Advising and supporting landowners 18

What

- 4. Planting and design 24
- 5. Long term management 26

How

- 6. Strategies, plans, policies, programmes and initiatives 32
- 7. Funding 34
- 8. Monitoring and evaluation 36
- 9. Research, evidence and mapping 38
- 10. Communications 40

Why

- 11. The economy and tourism 46
- 12. Woodfuel, timber and forest industries 48
- 13. Wildlife, biodiversity and ecosystems 50
- 14. Climate change 52
- 15. Flood alleviation and water management 54
- 16. Access, recreation and sustainable travel 56
- 17. Health and wellbeing 58
- 18. Natural play and education 60
- 19. Life-long learning, training, skills and jobs 62
- 20. Culture, heritage and landscape 64

Where

Cheshire West and Chester 70

Halton 72

Knowsley 74

Liverpool 76

Sefton 78

St.Helens 80

Warrington 82

Case studies

- 1. Bold Forest Park 20
- 2. Sefton Coast Woodlands 21
- 3. Green Streets in Knowsley 28
- 4. Wood Allotments 29
- 5. GRaBS 42
- 6. Forest School 43
- 7. Natural Choices 66
- 8. Natural Play in Euclid Park 67



Who

Partnership working is essential to the delivery of The Mersey Forest Plan. Only by working with other people, organisations and groups can we achieve the vision and produce a real impact across Merseyside and North Cheshire. This section sets out the policies relating to who we work with – broadly partners, communities, and landowners.

Policies

- 1. Partnership working 14
- 2. Empowering communities 16
- 3. Advising and supporting landowners 18

Case studies

- 1. Bold Forest Park 20
- 2. Sefton Coast Woodlands 21

Partnership working

We will deliver The Mersey Forest Plan through partnership working including seven local authorities, Natural England, the Forestry Commission, and the Environment Agency, as well as other public, private and community sector organisations. The partnership is coordinated by The Mersey Forest team.



1.1 Partnership working is central to The Mersey Forest and is essential in order for us to implement the policies and achieve the vision set out in The Mersey Forest Plan. The core partnership of seven local authorities – Cheshire West and Chester, Halton, Knowsley, Liverpool, Sefton, St.Helens, and Warrington – as well as Natural England, the Forestry Commission, and the Environment

WE'VE BEEN WORKING IN PARTNERSHIP FOR MORE THAN 20 YEARS

Agency is coordinated by The Mersey Forest team (to see the team members and their roles please visit our website¹²).

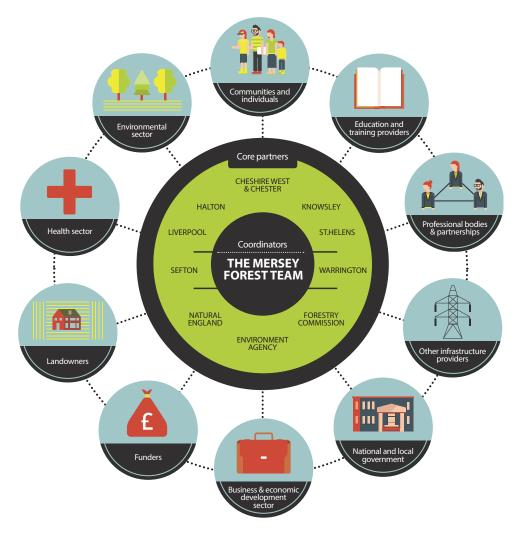
1.2 The vision and policies set out in The Mersey Forest

Plan are those of the combined partnership, and not just of the team. Officers and councillors from these organisations attend Steering and Working Groups to drive forward the delivery of the Plan. They coordinate and champion the Plan within their organisations, and encourage others to implement the policies to achieve the 'more from trees' vision.

- 1.3 The local authorities have a partnership agreement with each other, and contribute funding to The Mersey Forest team. The team and partners then draw down other funds to maximise the value and impact of all investments. Cheshire West and Chester Council is the host partner, providing employment, finance and accounting services. Community Forest Trust, a company limited by guarantee with charitable status, provides further support to The Mersey Forest Partnership.
- 1.4 The Mersey Forest is part of a national network of Community Forests and woodland initiatives. This network includes Red Rose Forest which operates in Greater Manchester and with whom The Mersey Forest shares a boundary and works closely.
- 1.5 In addition, we work with a wider range of partners in order to deliver The Mersey Forest Plan. These partners are from the public, private and community sectors; operate at different spatial

The Mersey Forest Partnership:

WIDER PARTNERS



scales from local and sub-national, to national and international; and play many different roles in helping to deliver The Mersey Forest Plan, such as setting policy, providing resources, enabling delivery, offering support, and actually delivering on the ground. Partners have their own reasons for getting involved: because our vision and policies align well with theirs, and our activities – which deliver many benefits – can complement and add value to their own. Landowners and local communities are especially important partners, who have real, tangible, and long-term interests in the success of The Mersey Forest.

authority boundaries, is of particular importance to local authorities in relation to their duty to cooperate under the Localism Act¹³. It provides an opportunity for partners to share solutions and learn from others experiences. Working across different sectors allows us to align objectives, funding, and resources to achieve a greater whole. And working across different spatial levels means that there is a short chain between communities

and local organisations, and sub-national and national organisations, thereby enabling local initiatives to have a strategic voice, and strategic priorities to be delivered locally and quickly.

- 1.7 The Mersey Forest team facilitates and enables the strategic context to allow for more effective local delivery. This involves participating in, coordinating and acting as the secretariat to a range of strategic partnerships such as the North West Forestry Forum, North West Green Infrastructure Forum, Natural Economy Investment Forum, Local Nature Partnerships, and Sefton Coast Partnership. We seek to influence other strategic partnerships such as the Local Economic Partnerships. This puts us in a good position to deliver locally on strategic landscape projects such as Atlantic Gateway/Adapting the Landscape.
- 1.8 To achieve our 'more from trees' vision, we work with anyone who wants to play! The success of The Mersey Forest to date is a result of a strong, diverse, and evolving partnership.

Related policies:

- 2. Communities
- 3. Landowners
- 6. Strategies
- 7. Funding
- 8. Monitoring
- 10. Communication

- 1. Bold Forest Park
- 2. Sefton Coast
- 7. Natural Choices

Empowering communities

We will encourage all to participate in the planning, enhancement and enjoyment of The Mersey Forest and, through their commitment to it, to play a part in its long-term stewardship and ownership.

SUSTAINABLE
WOODLAND
CULTURE NEEDS
TO BE BUILT FROM
THE GROUND UP.
WE APPLAUD
THE WORK OF
THE COMMUNITY
FORESTS IN
SUPPORTING
AND PROMOTING
COMMUNITY
ACTION ON TREES
AND WOODLANDS."

"A TRUE AND

GOVERNMENT FORESTRY AND WOODLAND POLICY STATEMENT¹⁴ 2.1 The Mersey Forest is a community forest. Without the community it would just be some trees! Community involvement, participation, and ownership are absolutely fundamental to the success of The Mersey Forest. The Mersey Forest is created with people, not just for people.

2.2 The Mersey Forest is home to 1.7 million people. The communities that live, work and play in The Mersey Forest are those who have the most to gain from its success, and who have the most to offer to make it a success. Empowering people is essential as it strengthens communities and improves quality of life, and ensures that the growing tree and woodland network across The Mersey Forest is used and cherished by local people, and hence is a more sustainable resource in the long run.



- 2.3 We recognise that different people will engage with The Mersey Forest in different ways, depending on their available time and abilities. We will support individuals, local communities and groups in a long term and meaningful way so that they can get the most from the Forest.
- 2.4 Our work encourages more people, from a wider range of backgrounds, to enjoy their local woodlands more often. We provide information on where to go for a walk, cycle ride, or horse ride, increase opportunities to see wildlife and re-connect with nature, and support a range of local events and projects to encourage people into their woodlands. Our website is a good starting point for information on this growing woodland resource. Individuals can sign up to be supporters of The Mersey Forest, which is free, and allows them to receive updates on our activities. It also adds their name to a growing list of people who are showing their support for our work, thereby enabling us to do even more (merseyforest.org.uk/ things-to-do/support-us-its-free).
- 2.5 We also help people to become more actively involved with their local trees and woodlands. This could be through telling us where they'd like to see more planting or improved management (merseyforest.org.uk/plan), having a say in the planning and design of new trees and woodlands, volunteering and getting actively involved in tree



planting and creating habitats such as hedges, ponds and wildflower meadows. We provide advice, support, and funding for community projects. Residents may ask for new trees planted on their street as part of our Green Streets programme, local community centres or grounds to be greened, and school grounds to be improved with new woodlands, orchards and growing areas. We also support teachers to become Forest School leaders and deliver their lessons outdoors. We encourage local businesses and social enterprises to make greater use of the expanding woodland resource, supplying or using local woodland products, or providing recreation, tourism, and training opportunities in local woodlands.

- 2.6 Support and training can increase the capability and capacity of voluntary groups, enabling them to play a much more active role in fund raising and developing social enterprises to secure the future of our trees and woodlands.
- 2.7 Since 1998, The Mersey Forest has supported a network of Friends of Woodlands groups which anyone can join (merseyforest.org.uk/things-to-do/join-a-community-group). These groups help manage their local woodlands and our aim is to assist them in becoming increasingly self-sufficient, whilst recognising that longer term support is also required. Depending on the group, we help with a range of activities, from

setting up and managing the group, creating woodland management plans, and accessing funds for specific projects and events, such as practical task days, and courses and workshops to learn new skills. We also work with a wide range of communities to run events and training, covering diverse topics from tree planting, hedge laying, pond creation, learning how to make their area better adapted to climate change, and wildlife photography. Further advice is provided through a range of 'How to' guides. Engaging people through trees and woodlands can help to bring communities together, making them more resilient and cohesive, and acting as a springboard for engagement on a wider range of issues¹⁵.

2.8 Over the years we have worked on numerous projects and in different capacities, alongside rural and urban communities, schools, young and elderly people, Friends of Woodland groups, ethnic minorities, faith groups, and disadvantaged communities. We will continue to develop links wherever possible with a range of established local groups. As a result of The Mersey Forest, there are now more woodlands near to urban, deprived and ethnic minority communities 16, which means that there are increasing opportunities to engage with people who may typically be left out of environmental projects and programmes.

Related policies:

- 1. Partnership
- 3. Landowners
- 16. Recreation
- 18. Education
- 19. Jobs
- 20. Culture

- . Green Streets
- 4. Wood Allotments
- 8. Natural Play

Advising and supporting landowners

WE'VE WORKED
WITH MORE THAN

500

LANDOWNERS
IN THE LAST
TEN YEARS,
DEVELOPING
LONG-TERM
RELATIONSHIPS
WITH MANY¹⁷

We will work with public and private landowners and managers in rural and urban areas to encourage, advise, and support them to plant and manage trees, woodlands, and associated habitats, as appropriate, on their land.

3.1 In order to plant and manage trees and woodlands to achieve our 'more from trees' vision, we need to engage and work with willing landowners. This makes landowners a crucial partner within The Mersey Forest.

- 3.2 There are numerous public and private landowners across rural and urban areas of The Mersey Forest, including our local authority partners, schools, hospitals, Forestry Commission, Woodland Trust, businesses, golf courses, private estates, farmers, communities, and individuals.
- 3.3 We work with this diverse range of landowners to encourage them to plant and manage trees, woodlands, and associated habitats on their land; enabling access to a range of grants, funding, and incentives, and providing advice, support and training as appropriate.
- 3.4 The Mersey Forest team provide independent advice and information to landowners, managers and businesses about the range of grant schemes available for planting new woodland or managing existing woods, and can help at every step of the way, from site visits, to filling in grant applications, and in some cases appointing contractors. We can also advise on managing

- woodlands for fuel, either for personal use or to sell, with specific technical advice on all aspects of the woodfuel supply chain. We actively promote existing grant schemes to encourage tree and woodland planting and management by farmers and other landowners. We run training events for landowners covering aspects such as managing woodland for woodfuel, sustainable woodland management, and woodfuel quality.
- 3.5 Every landowner has a different reason for wanting to plant and manage trees and woodlands (see diagram), and we can help them to design woodlands to suit their needs. We work to integrate tree and woodland planting and management with what landowners want to achieve from their land be it economic gain, improved biodiversity, educational use, increased recreation and amenity value, an income from carbon trading, woodland certification, etc, or a mixture of some or all of these. We work with landowners over a long time period to build up trust; this longer term perspective and relationship helps to take into account changes to their circumstances over time.

Related policies:

- 1. Partnership
- 2. Communities
- 4. Planting
- 5. Management
- 7. Funding
- 12. Timber

- 1. Bold Forest Park
- 2. Sefton Coast



Case study: Bold Forest Park



Since 1991, The Mersey Forest has brought together a range of partners to transform an area of St.Helens, previously dominated by colliery spoil heaps, into a burgeoning Forest Park and natural asset. South St.Helens has faced significant social, economic and environmental challenges since the demise of the local coal mining industry. However, the creation of a cluster of community woodlands spanning 220 hectares, including Sutton Manor, Clock Face Country Park and Griffin Wood, has dramatically improved the image of the area and offers a future source of economic development.

Landowners including The Forestry Commission and St.Helens Council are working together with the local community to harness the collective potential of the maturing woodlands under the banner of Bold Forest Park. The woodlands are already proving a popular local resource, attracting 200,000 visitors per year. In an area where health and wellbeing are important considerations, the Forest Park provides a valuable space for walkers, cyclists and families.

Partners and funders include:

St.Helens Council Forestry Commission ERDF Objective One NWDA Natural England Big Lottery Fund EU Interreg IVB St.Helens Chamber Bold Parish Council Local community

Related policies:

1. Partnership

7. Funding

11. Economy


16. Recreation

20. Culture

Read the full case study:

merseyforest.org.uk/boldforestpark

Case study: Sefton Coast Woodlands



Visited by thousands of people each year, Sefton's coastal woodlands were planted over a century ago and provide a magnificent backdrop to the internationally important open dune habitats. Crucially, they are also one of the few remaining habitats in the UK for the red squirrel. Prior to the Sefton Coast Woodlands Forest Plan, however, the woodlands faced significant challenges. There was a lack of investment and no collective long-term vision among the fragmented ownership. This led to the woodlands becoming under-managed. To remedy this, The Mersey Forest was asked to engage as many of the coast's woodland owners as possible and to work with them to develop a comprehensive and long-term plan.

Key issues addressed by the 20-year plan include sustainable management of the woodlands, red squirrel conservation, and supporting recreation and tourism. Management to achieve these aims is carried out by the woodland owners through a successful voluntary partnership. Much has been achieved by this alliance of landowners, including generating sustainable wood products from the woodlands, working with European partners on climate change adaptation, and supporting the economy by providing training opportunities for young people and adults with learning difficulties.

Partners and funders include:

Sefton Council Natural England Forestry Commission National Trust The Wildlife Trust for Lancashire, Manchester & North Merseyside Broad range of landowners ERDF Objective One Heritage Lottery Fund ForeStClim (EU Interreg IVB programme) EU Objective One Natural England Big Lottery Fund EU Interreg IVB

Related policies:

1. Partnership

3. Landowners

5. Management

13. Wildlife 14. Climate

20. Culture

Read the full case study:

merseyforest.org.uk/ seftoncoast



What

Our work includes tree and woodland planting and management in both urban and rural areas. This is not undertaken for its own sake, but in order to get 'more from trees' – the many benefits of trees and woodlands set out under the Why policies (see policies 11-20). This section sets out the policies relating to this physical transformation of the land.

Policies

- 4. Planting and design 24
- 5. Long term management 26

Case studies

- 3. Green Streets in Knowsley 28
- 4. Wood Allotments 29

Planting and design

9 MILLION

THE NUMBER OF TREES OUR PARTNERSHIP HAS PLANTED SO FAR IN MERSEYSIDE AND NORTH CHESHIRE²⁹

We will plant trees, woodlands and associated habitats on public and private land in urban and rural areas. Their design will meet the landowners' needs, support long term tree and woodland health and resilience, provide multiple benefits as desired by local communities and partners, and be appropriate to their context. Planting is guided by our Where policies and the UK Forest Standard. It takes into account factors such as landscape, heritage, biodiversity, soils, climate, agricultural land quality, long term management, green infrastructure needs, and Local Plans.



Tree planting in The Mersey Forest has been three times as prolific as the England average (1991 to 2012)¹⁸

4.1 Around 3,000 ha of woodland or nine million trees have been planted since The Mersey Forest was established in 1991¹⁹, with local communities playing an active part in this. Woodland cover has doubled, from 4% to 8%. We have also created a mixture of other habitats to ensure a greater diversity for wildlife, such as hedgerows, ponds, and wildflower meadows.

- 4.2 Woodland planting levels vary year on year. This is due to factors such as changing agricultural subsidies, commodity prices, and land availability and ownership. However, it is estimated that the rate of planting in The Mersey Forest has been more than three times higher than in the rest of England between 1991 and 2012. This is despite the fact that The Mersey Forest is relatively more urban, with urban areas covering 20% compared to 5% of England²⁰.
- 4.3 This enhanced level of planting is due to the activities of The Mersey Forest partnership, and the targeting of incentives to the area. Whilst challenging, it is imperative that we continue to plant trees and woodlands across both rural and urban areas. It is fundamental to achieving our 'more from trees' vision, which seeks to bring woodland cover in The Mersey Forest up to 20% (this is the equivalent of planting another 15,000 hectares of woodland) and plant individual trees.
- 4.4 Significant tree and woodland planting is advocated for its many benefits for people, the environment, and the economy (see the Why policies). In the North West of England, there is a call to radically increase tree planting and double woodland cover by 2050²¹. Nationally, there are calls for woodland to be expanded from 10% to 15% of England's land area by 2060²²; and a Woodland Potential Calculator will assess the extent to which this is achievable and desirable in different areas²³. Within The Mersey Forest, planting targets remain ambitious (see the Where policies) and have been determined with partners and through the consultation on The Mersey Forest Plan.
- 4.5 We plant trees and woodlands on many different land types across rural and urban areas, including derelict land, and public land, employment sites, transport corridors, exlandfill sites, temporary planting, and new developments. We also plant trees on agricultural land and encourage the adoption of agro-forestry approaches. We work alongside landowners, partners, and communities, to realise the opportunities and overcome the challenges associated with each land type and to get communities actively involved in the design and planting where possible. Urban tree planting is increasingly important, and whilst there is less scope here for larger woodlands, there is significant scope for tree planting in, for example,



85

PERCENT OF
PEOPLE THINK
PLANTING MORE
WOODS IS A
HIGH PRIORITY
AND MORE STREET
TREES ARE ALSO
CONSIDERED
IMPORTANT²⁸

streets, road verges, parks, school and faith grounds, residential gardens, and smaller parcels of land. Urban trees are vital as they bring The Mersey Forest literally to peoples' doorsteps, and provide a huge range of benefits.

- 4.6 Over 90% of the trees planted through our Green Streets programme survive; in woodland plantings the survival rate is over 80%, but arguably the lower survival rate here is less of an issue than within streets where the loss would be more noticeable²⁴.
- 4.7 Each planting scheme is designed to meet the objectives of the landowner, be appropriate to its context (the right tree in the right place), achieve multiple benefits where possible, and support long term tree and woodland health and resilience (this is especially important with increasing threats from pests and diseases and a changing climate). Appropriate planting is guided by our Where policies and a range of factors such as landscape character, heritage, biodiversity, soils, climate, quality of agricultural land, long term management issues, green infrastructure needs²⁵, Local Plans, and the desires of communities and partners. All of this informs:
- Where we plant in some instance planting will be inappropriate

- The form of the planting e.g. individual trees, clusters of trees, copses, linear woodlands, hedgerows and hedgerow trees, extensions of existing woodlands, woodlands incorporating significant open spaces, and large woodland blocks
- The choice of species we plant a mixture of species, including native broadleaves, nut, fruit and berry trees, attractive and ornamental trees, conifers, and non-natives where appropriate
- The provenance of seeds and trees choosing local, UK, and in some instances European sources.
- 4.8 All planting is in accordance with the UK Forestry Standard²⁶, which is a government endorsed reference standard for the planning, design and management of forests to ensure sustainability. It sets out legal and good practice requirements, with specific guidelines relating to biodiversity, climate change, the historic environment, landscape, people, soil, and water. In urban areas, we also support the 12 principles of Trees in the Townscape²⁷ (see policy 6 where the principles are set out), which include three relating to design (make tree friendly places; pick the right trees; seek multiple benefits) and three relating to planting and protection (procure a healthy tree; provide soil, air and water; and create stakeholders).

Related policies:

- 1. Partnership
- 2. Communities
- 3. Landowners
- 5. Management
- 7. Funding
- 8. Monitoring

- 1. Bold Forest Park
- 3. Green Streets

Long term management

Provision will be made for the establishment and long term management of new trees, woodlands, and associated habitats. Management plans will be prepared and implemented for existing and new woodlands, in order to meet the landowners' needs, support long term tree and woodland health and resilience, and provide multiple benefits, as desired by local communities and partners, and meet the UK Forest Standard, taking into account landscape character and biodiversity.

5.1 There are now over 11,000 ha of woodlands in The Mersey Forest³¹. The long term management of this considerable resource is crucial for it to achieve its full potential and bring 'more from trees'. As the new trees and woodlands planted begin to mature, it is an opportune time to reflect on their ongoing management.

THREE TIMES MORE LOCAL WOODLAND IS MANAGED NOW THAN BEFORE THE MERSEY FOREST BEGAN³⁰ 5.2 At the outset of The Mersey Forest, 2,000 ha of woodlands were managed. This has now more than trebled, with over 7,000 ha of woodlands brought into management. Managed woodland accounts for 65% of woodland in The Mersey

Forest³², compared to an England average of 50%. There are calls to increase the proportion of woodlands in England managed to the UK Forestry Standard, from a current level of 50% to 80% in the next ten years³³.

5.3 Woodlands can be managed for multiple reasons, and we work alongside landowners, partners, and communities to ensure that each woodland is managed to meet their requirements, achieve as many wider benefits as possible, and support long term tree and woodland health and resilience. For example, management can make safe, accessible, and attractive places to visit and discourage anti-social uses; with benches, footpaths, cycleways, signposts, natural play features, and interpretation boards. Traditional management such as coppicing, thinning and creating open spaces and other habitats can improve their value for wildlife. Woodlands can be managed to be provide high quality timber and woodfuel, and yield climate change and water management benefits. The level and type of management varies considerably, from conscious decisions to do nothing, to one off interventions and regular activity. Wherever possible we encourage continuous cover forestry³⁴, engage communities on management activities, and try to minimise disturbances.

5.4 The costs of managing woodland can be markedly cheaper than maintaining amenity grasslands³⁵. Moreover, whilst it is easy to view management as a cost, well managed woodlands can be economically viable, providing a resource or income through timber and woodfuel products. There are lots of creative and exciting



management mechanisms which bring socioeconomic and environmental benefits, linking different agendas, and thereby pooling resources across departments and organisations. This could involve business Corporate Social Responsibility programmes, Intermediate Labour Market teams as a route to future employment, or volunteers and Friends of Woodland groups resulting in more active, healthy, and strong communities who cherish their local environment. Innovative links can also be made to users of the harvested material, such as arts and crafts groups and individuals with wood burning stoves.

5.5 We work with landowners and communities when planting, and with existing woodland owners and users, to help them write long term management plans. These can help secure grants for planting and management, and safeguard the investment in trees and woodlands for decades to come. All management is in accordance with the UK Forestry Standard³⁶. This is a government endorsed reference standard for the planning, design and sustainable management of forests. It sets out legal and good practice requirements, and includes specific guidelines regarding biodiversity, climate change, the historic environment,

landscape, people, soil, and water. In urban areas, we also support the 12 principles of Trees in the Townscape³⁷ (see policy 6 where the principles are set out), which include three relating to management and monitoring.

5.6 The Mersey Forest team also work with landowners to certify their woodlands. This means that woodland owners can label their products as from a sustainably managed source. The UK Woodland Assurance Standard³⁸ is a voluntary independent certification, based on the requirements of international schemes (such as the Forest Stewardship Council³⁹) and the UK Forestry Standard. Within The Mersey Forest, all of the woodlands owned by St.Helens Council and by the Coast and Countryside Service of Sefton Council have been certified⁴⁰.

5.7 We aspire to bring more woodland into management and certification, and to encourage innovative and economically viable management approaches. We will continue to work with partners to secure funding (at the outset wherever possible) for long term management (and in perpetuity where this is possible), which we recognise as a crucial issue.

Related policies:

- 1. Partnership
- 2. Communities
- 3. Landowners
- 4. Flancing
- 7. Funding
- 8. Monitoring

- 1. Bold Forest Park
- 2. Sefton Coast
- 4. Wood Allotments

Case study: Green Streets in Knowsley



Since 2008, The Mersey Forest has planted thousands of street trees through its Green Streets programme. Green Streets works in areas of deprivation, brightening residential areas previously bereft of greenery, making them more wildlife friendly and resilient to climate change. It also boosts health and wellbeing and the use of sustainable transport options, encouraging people to walk or cycle to school and work by greening the links to areas of employment, education and training.

In Knowsley alone, we've worked alongside residents to plant over 300 trees, in the neighbourhoods of Huyton, Halewood, Kirkby and Northwood. To do this, we work with a range of partners, including local businesses, housing associations, funding bodies and local authorities. In 2012, we secured funding from the Local Sustainable Transport Fund, which we will be using to deliver over 4km of greener walking and cycling routes in Kirkby. The funding will see The Mersey Forest plant street trees in St.Helens, the Wirral, Liverpool and Sefton over the coming years, greening a total of 22km of streets.

Partners and funders include:

Knowsley Council Knowsley Housing Trust ERDF Objective One Neighbourhood Renewal Fund The Big Tree Plant EU Interreg IVB Forestry Commission Newlands programme EU Objective One Natural England Big Lottery Fund Local Sustainable Transport Fund (funded by Department for Transport) Merseytravel

Related policies:

2. Communities
4. Planting

4. Planting
7. Funding

13. Wildlife 16. Access

17. Health

Read the full case study:

merseyforest.org.uk/ greenstreetsknowsley

Case study: Wood Allotments



Wood allotments is a new scheme developed in The Mersey Forest which enables woodland owners to engage local communities and manage their woods at the same time. The concept is simple. Local wood burning stove and fire owners pay a small fee to the landowner for the chance to harvest logs from carefully marked trees within a young woodland. They get fresh air, exercise, new skills, and a cheap, locally sourced renewable fuel, while the woodland receives important thinning to ensure its future health.

To put the idea to the test, Cheshire West and Chester Council and community group the Friends of Anderton and Marbury created an initial pilot wood allotment in 2011 in a young plantation at Carey Park, part of Northwich Woodlands. The pilot has proved extremely popular and has now been run for two consecutive winters. This success has meant that local authorities in Knowsley, Sefton and Liverpool are now interested in developing wood allotments of their own.

Partners and funders include:

Cheshire West and Chester Council Friends of Anderton and Marbury

Related policies:

2. Communities

5. Management

12. Timber

cies:

16. Recreation

mersey forest.org.uk/woodallot ments

Read the full case study:



How

In order to deliver The Mersey Forest Plan efficiently and effectively, a lot of work is required in the background to ensure ongoing support and resources. This section sets out the policies relating to this groundwork.

Policies

- Strategies, plans, policies,
 programmes and initiatives 32
- 7. Funding 34
- 8. Monitoring and evaluation 36
- 9. Research, evidence and mapping 38
- 10. Communication 40

Case studies

- 5. GRaBS 42
- 6. Forest School 43

Strategies, plans, policies, programmes and initiatives

We will seek to influence the development of policies, to ensure the relevance of The Mersey Forest Plan to evolving policy contexts from European to local levels, and to provide opportunities to implement its policies. We will incorporate its vision and policies into partners' strategies, plans, policies, programmes and initiatives.

Related policies:

- 1. Partnership
- 7. Funding
- 8. Monitorino
- 9. Research
- 10. Communication

Related case studies:

- 5. GRaBS
- 7. Natural Choice:

6.1 The world of strategies, plans, policies, programmes and initiatives has changed greatly over the lifetime of The Mersey Forest, and will continue to evolve. It is crucial that we scan the horizon and work with partners to get the best policy framework to deliver The Mersey Forest Plan.

- different agendas, including those not traditionally associated with trees and woodlands, and across departments within our partner authorities. We use the latest evidence to demonstrate its relevance to these agendas, and work with partners to embed our 'more from trees' vision and policies into as many other strategies, plans, policies, programmes and initiatives as possible. This ensures ongoing policy support and provides opportunities to access funding and deliver The Mersey Forest Plan.
- 6.3 Our local authority partners' own strategies, plans, policies, programmes and initiatives are crucial here, as are those of the wider partnership of public, private and voluntary sector organisations. The Mersey Forest team influence policy by participating in, coordinating and acting as secretariat to a range of strategic partnerships such as the North West Forestry Forum, North West Green Infrastructure Forum, Natural Economy Investment Forum, Local Nature Partnerships, and Sefton Coast Partnership. The team also seeks to influence other partnerships such as the Local Economic Partnerships. This puts us in a good position to deliver locally on strategic initiatives such as Atlantic Gateway / Adapting the Landscape.
- 6.4 The statutory planning system is a crucial policy hook. The National Planning Policy Framework⁴¹ states that an "approved Community Forest plan may be a material consideration in

The Mersey Forest is relevant to a wide range of agendas:



preparing development plans and in deciding planning applications". Local authorities set the context for new developments in their area within their Local Plans. They can also take opportunities to support and resource The Mersey Forest, for example through developer contributions, the Community Infrastructure Levy, and the duty to cooperate. Resources secured through planning are matched with other funds to achieve a greater outcome. The team support Local Authority Local Plans and tree and woodland strategies to avoid unacceptable loss or damage of trees, set appropriate levels of replacement planting, encourage planting as a setting for new developments (both on site and in other suitable locations), and cover long term maintenance costs. Area based and neighbourhood plans can also support The Mersey Forest. The Mersey Forest Plan can be used by planners to support the development control process, helping to strengthen cases at planning appeal, public inquiry, and Examination in Public.

6.5 The planning of trees and woodlands does not happen in isolation from that for other green space and natural environmental components, and is increasingly aligned through green infrastructure and ecosystems approaches. Green infrastructure is "our life support system – the network of natural environmental components and green and blue spaces that lie within and between our cities, towns and villages, which provide multiple social, economic and environmental benefits"⁴². Trees and woodlands are important components of this, and therefore green infrastructure policies and ecosystems

approaches also support The Mersey Forest. The Mersey Forest can deliver green infrastructure actions relating to trees and woodlands, and can help to meet green infrastructure needs. There are now a number of green infrastructure plans and strategies in place across The Mersey Forest, and the team helps raise the profile in the North West of England⁴³ and beyond.

6.6 In urban areas, we support the 12 principles set out in Trees in the Townscape⁴⁴, which include three relating to planning:

Plan	1. Know your tree resource 2. Have a comprehensive tree strategy 3. Embed trees into policy and other plans
Design	4. Make tree friendly places 5. Pick the right trees 6. Seek multiple benefits
Plant/ Protect	7. Procure a healthy tree 8. Provide soil, air and water 9. Create stakeholders
Manage/ Monitor	10. Take an asset management approach 11. Be risk aware (rather than risk averse) 12. Adjust management to needs

6.7 We involve partners, communities, and landowners in the planning of The Mersey Forest to ensure that trees and woodlands are planted where people want them, are designed and managed to bring benefits, and are cherished by local communities. The Mersey Forest Plan itself has been co-created in consultation with partners and communities, and includes area specific policies (see the Where policies). It is a locally developed plan which is approved by national government.

"AN APPROVED
COMMUNITY FOREST
PLAN MAY BE
A MATERIAL
CONSIDERATION
IN PREPARING
DEVELOPMENT
PLANS AND IN
DECIDING PLANNING
APPLICATIONS"

NATIONAL PLANNING POLICY FRAMEWORK⁴⁵

Funding

The local authority partners will contribute core funding. The Mersey Forest team will secure and manage additional funds from grants, consultancy work, corporate social responsibility, unrestricted donations, and other innovative mechanisms such as through the planning system. We will provide funding to those involved in the planting, management, and use of trees and woodlands.

Related policies:

- 1. Partnership
- 6. Strategies
- 8. Monitoring
- 9. Research
- 10 Communication

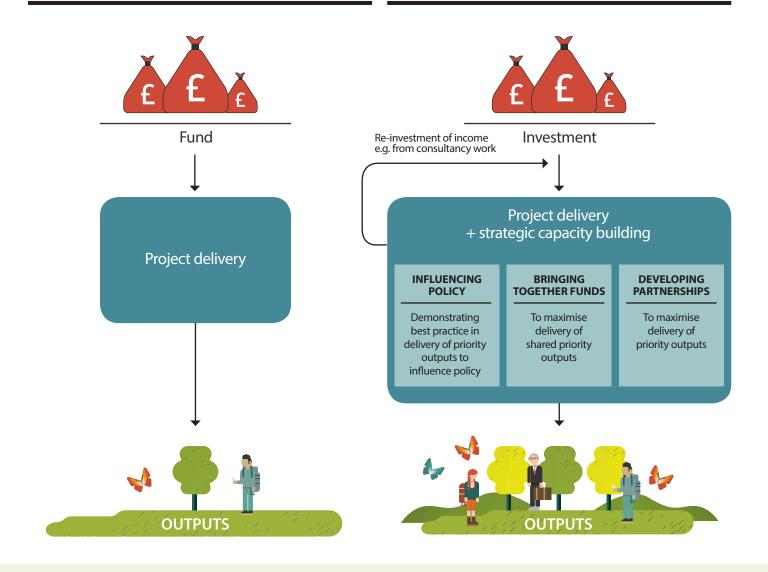
Related case studies:

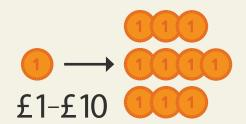
- 1 Rold Forest Park
- 3. Green Streets
- 7. Natural Choice
- 7.1 On average, for every £1 of core funding contributed to The Mersey Forest by our local authority partners, £10 of additional funding is secured from other sources⁴⁶. This is because, rather than using a traditional funding model we use an investment model (see diagram). This makes The Mersey Forest excellent value to investors, and means that investment supports strategic capacity building activities such as partnership development and policy influencing, as well as maximising funds available (through bringing different funds together). It allows us to take a long term approach to funding in order to deliver The Mersey Forest Plan.

- 7.2 We bring together income streams from a wide range of sources, including public and private sectors, grant giving bodies, local and national government, and European funds. Our funding can be grouped into four main categories: grants, consultancy work, corporate social responsibility⁴⁷, and unrestricted donations. The Mersey Forest team use the latest evidence to demonstrate the relevance of The Mersey Forest to a range of agendas - how it can achieve 'more from trees' – in order to secure funds, including from sources which may not have traditionally been associated with the tree and woodland agenda. We are always looking for new funding opportunities and explore innovative mechanisms such as through the planning system, the Community Infrastructure Levy⁴⁸, and Payments
- for Ecosystem Services⁴⁹. Consultancy work by The Mersey Forest team is part of the funding mixture⁵⁰. This brings in finances, raises the profile of The Mersey Forest, and maintains the expertise of the team in key areas (such as green infrastructure, climate change adaptation, and biomass). Once income is secured, an important part of the work of The Mersey Forest team is in effectively managing these funds.
- 7.3 By matching and attracting funds (bringing funds together), we support a range of activities on the ground, which are delivered by The Mersey Forest partnership, including local communities and landowners. Activities include tree and woodland planting and the long term management of the woodland resource. It also helps to fund activities relating to the use and enjoyment of trees and woodlands. Further, support and training can increase the capability and capacity of community groups, enabling them to play a much more active role in fund raising and developing social enterprises to secure the future of our trees and woodlands. We will continue to work with partners to develop innovative approaches to secure funding for long term woodland management, which we recognise as a crucial issue to address.
- 7.4 Our annual Mersey Forest Delivery Plan⁵¹ sets out updated details on funding.

TRADITIONAL MODEL

INVESTMENT MODEL





On average, for every £1 of core funding contributed to The Mersey Forest by our local authority partners, £10 of additional funding is secured from other sources ⁵²



£41 million of investment in projects has been secured so far 53

Monitoring and evaluation

We will continue to monitor, evaluate and report on progress to deliver The Mersey Forest Plan.

- 8.1 We have been gathering data annually about progress in delivering The Mersey Forest Plan since 1991. We have over 20 years of data, much of which is collected by our partners.
- 8.2 The Mersey Forest team provide the data to our partners and report it to our Steering Group, so that they can see the progress being made in their areas. The local authorities are required to submit data (set out in the Single Data List⁵⁴) to the national government, and the data we gather can contribute to this. In addition, whilst there are no formal national reporting requirements, we report annually to the Department for Environment, Food and Rural Affairs (Defra), and other interested bodies. Our work in delivering The Mersey Forest Plan will also contribute locally to Defra's Sustainable Development Indicators⁵⁵.
- 8.3 The data can be analysed in numerous ways. It can be compared to baseline figures from before the inception of The Mersey Forest to see the difference that has been made. Annual variations and longer term trends can help identify any potential issues to overcome. And it can be compared with national trends to see our impact. We increasingly use a geographic information system to capture data, so that we can see the changes made spatially.
- 8.4 In addition to this annual monitoring, the team undertakes a variety of evaluations and studies. These include:

• Public awareness surveys⁵⁶ – To gain an

understanding of awareness of The Mersey Forest, levels of support for the work we do, and information on visits to woodlands. Telephone interviews with 1,104 and 1,121 residents were undertaken in 2006 and 2010, respectively.

- Partner surveys⁵⁷ To gather information on the perceptions of different partners about The
 Mersey Forest and how it operates, in order to meet expectations.
 - Funder and supplier surveys To gain different perspectives on The Mersey Forest.
 - Team surveys To continue to develop The Mersey Forest team.
 - Comparator study⁵⁸

 To assess the social,
 economic and environmental impact of The
 Mersey Forest, both when compared with
 adjacent areas and when compared with data
 from before The Mersey Forest's inception.
 - Economic valuations⁵⁹ To quantify the benefits generated by interventions.
 - Project evaluations⁶⁰ To demonstrate the impact of specific projects.
 - 8.5 As part of this monitoring, the team archives news stories and blogs, gathers quotes from people who have been involved, and keeps an active record of photographs. Our archive includes over 46,000 photos taken to date.
 - 8.6 Monitoring and evaluation is vital to show the outcomes from investments in The Mersey Forest. It helps us to demonstrate the difference that The Mersey Forest makes and to effectively communicate and promote our achievements, many of which have been highlighted throughout this Plan. It also underpins our ongoing work, provides evidence for policy advocacy and to incorporate into funding bids, helps target specific interventions, and informs research. The Mersey Forest team will continue to work with partners to develop what we monitor and how we do this.
 - 8.7 Our annual Mersey Forest Delivery Plan⁶¹ sets out updated monitoring figures.

Related policies:

- 1. Partnership
- 6. Strategies
- 9. Research
- 10.Communicatio

- 2. Sefton Coast
- 3. Green Streets
- 7. Natural Choices







66 The Mersey Forest has made a major contribution to the area, both when compared with adjacent areas and when the present day is compared with data from before the Forest's inception, delivering social, economic and environmental benefits

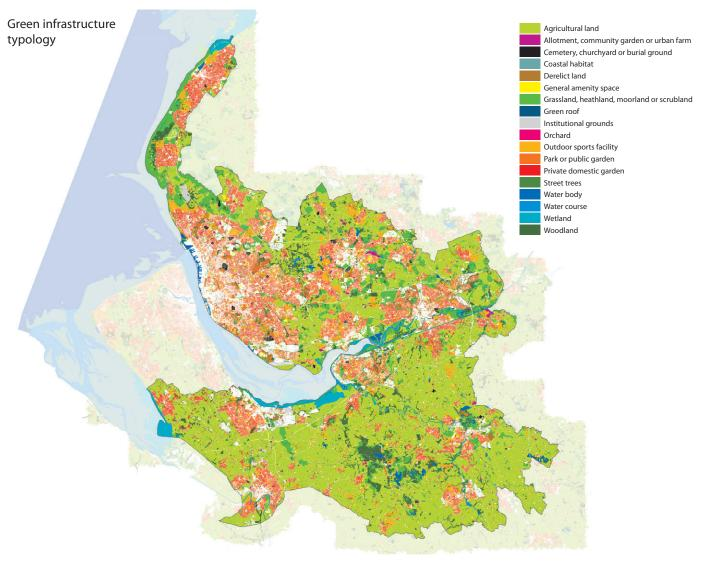
Research, evidence and mapping

We will ensure that ongoing planning and delivery of The Mersey Forest Plan is informed by a robust evidence base, drawing on the latest research and mapping. We will encourage and support research and debate into key issues impacting on the delivery of The Mersey Forest Plan.

LIVERPOOL'S GREEN
INFRASTRUCTURE
STRATEGY,
DEVELOPED BY
THE MERSEY
FOREST TEAM,
WAS COMMENDED
AT THE ROYAL
TOWN PLANNING
INSTITUTE
AWARDS⁶³

9.1 Research, evidence and mapping underpins the delivery of The Mersey Forest Plan. It helps us to strengthen the case as to why The Mersey Forest is important and to refine how we implement the policies, enabling us to be reflective practitioners.

- 9.2 The Mersey Forest Plan is informed by up-todate research and mapping. For example, it makes use of data from our ongoing monitoring, as well as mapping undertaken to aid green infrastructure planning within Liverpool City Region and across our area⁶⁴. A strong evidence base is essential as, in line with the National Planning Policy Framework⁶⁵, The Mersey Forest Plan "may be a material consideration in preparing development plans and in deciding planning applications". It also makes us better equipped to demonstrate the benefits of planting and managing trees and woodlands to a broad range of partners, landowners, and funders. It ensures that our actions and communications are informed by the latest thinking and best practice in community participation, design, planting and management, in order to get 'more from trees'.
- 9.3 Staying informed of and contributing to research ensures that The Mersey Forest remains relevant and delivers on key and emerging agendas. For example, in the early 1990s climate change was not the key policy driver that it is now. Whilst the original Mersey Forest Plan referred to the benefits of trees and woodlands in locking up carbon and improving the local climate of open spaces, in this latest version of the Plan climate change has increased prominence and a dedicated policy. Similarly, whilst education features in the original Mersey Forest Plan, our recent work has focussed on helping teachers to become Forest School leaders and is backed up by research that The Mersey Forest team have been involved with, evaluating the impact of Forest School on pupils, teachers and parents⁶⁶. The team are involved in research on green infrastructure agendas, including through the North West Green Infrastructure Think Tank which engages with academics.
- 9.4 Mapping is an increasingly important aspect of our work, helping with planning and delivery, demonstrating where activity



Crown Copyright and database right 2013 Ordnance Survey 100031461

has taken place and where it is most needed, and informing green infrastructure planning. The team have pioneered an innovative green infrastructure mapping approach which has been acknowledged nationally⁶⁷, applied in different contexts across Europe⁶⁸, and has even informed green infrastructure planning in African cities⁶⁹. It has been used to underpin green infrastructure strategies, including Liverpool's Green Infrastructure Strategy and Liverpool City Region's Green Infrastructure Framework, and can help to target and guide what is most needed from the woodland planting set out in the Where policies of this Plan.

9.5 Over the years, the team have developed strong relationships with universities; their research informs our work and vice versa. The team work with universities in a number of ways: giving lectures, working on research projects alongside academics, being interviewed for student and academic projects, contributing to and co-funding theses, hosting placements,

employing recent graduates, evaluating our projects, authoring academic papers, and presenting at conferences.

- 9.6 The Mersey Forest team encourages ongoing debate within the wider environmental sector and beyond, through involvement and often coordination of key networks, including the North West Green Infrastructure Think Tank and Forum, the North West Forestry Framework, and the Network for Early Career Researchers of Ecosystem Services.
- 9.7 In addition, we will encourage citizen science, which has an important role to play in aiding research and monitoring, with members of the community helping to collect larger data sets than would otherwise be possible. This has been used to date in looking at issues such as wildlife recording⁷⁰, tree diseases⁷¹ and the recording of seasonal events⁷². The use of technology can also assist in the gathering of such data.

Related policies:

- 1. Partnership
- 6. Strategies
- 7. Funding
- 8. Monitoring
- 10. Communication

Related case studies:

- 2. Sefton Coast
- 5. GRaBS
- 6. Forest School

39

Communications

We will connect with, listen to, inform, energise, and influence key audiences ranging from local communities to national decision-makers. Our communications will promote the benefits of trees and woodlands, as well as progress towards delivering The Mersey Forest Plan, in ways that resonate with our audiences, using a wide range of online and offline communication channels.



£180K THE AMOUNT OF PRESS COVERAGE

THAT THE MERSEY FOREST RECEIVES PER YEAR IN LOCAL, NATIONAL AND TRADE PUBLICATIONS⁷³ 10.1 Strong communication is essential to delivering The Mersey Forest Plan and achieving our 'more from trees' vision. It underpins the existing partnership and helps us engage new partners and funders. It creates vital public and political support for our work. And it inspires more people to appreciate, enjoy and play an active role in their local woodlands. This helps to create a new woodland culture where trees are part of our consciousness and everyday lives.

10.2 It is something that all partners can and should contribute towards. Through our full range of communications channels, together we aim to:

 Build our audience by reaching and connecting with local people, communities and groups, landowners, officers and councillors within our local authority partners, and with the wider partnership, spanning both public and private sector, and local, national and European organisations.

- Listen carefully and regularly to our audience to help inform everything we do. This ranges from regular face-to-face meetings within the partnership, through to keeping abreast of relevant opportunities and public opinion on social media. The Mersey Forest Plan itself has been developed in close consultation with local communities and partners.
- Promote our achievements in ways that are meaningful to our audience, and ensure that our accomplishments are recognised and valued for the economic, social and environmental benefits that they bring. This generates increased public and political support for The Mersey Forest, aiding future delivery, and provides recognition and valuable publicity for partners.
- Inspire local communities and visitors to make even greater use of local woodlands, and to get involved in planting and woodland management. This leads to healthier, happier, more environmentally-aware people – and more cohesive communities.

Some of the ways The Mersey Forest communicates

On paper

on pape

Press releases

We target local, regional and national publications and leading trade journals. In 2012, we generated £181,714 in equivalent advertising value through our press activity.



Case studies

A visual and concise medium, demonstrating the impact of our work on a range of agendas. They aid our influencing and fundraising.



Academic papers

The Mersey Forest team authors and contributes to academic papers on subjects ranging from natural play to forestry, helping strengthen our reputation.



Leaflets and flyers

These promote events and provide information and guidance. Includes our popular series of "How to" guides for landowners and community groups.



The Mersey Forest Plan

This plan sets out our long-term vision and priorities, and is an important pillar of our communications.



Reports

These summarise key projects, further understanding of important issues, and help to influence policy.

Online



merseyforest.org.uk

Contains information about our work for a range of audiences. We update the news section weekly and encourage partners to link to the site.



Social networks

Social media gives us the power to speak directly with some of our key audiences.



discoverthemersey forest.co.uk

This site gives people information about walking, cycling and horse-riding routes in The Mersey Forest area.



Blogs

We administer a number of other websites apart from our own, including five "Friends of the Woodlands" blogs.



E-newsletters

Issued quarterly to our partners and to our 1500 supporters, these provide tailored news from each local authority.



Search engine marketing

Search engine optimisation and Google advertising increases our visibility, driving traffic to our website.



Online marketing campaigns

Campaigns such as Walk in the Woods Month encourage our followers to engage with our brand and their local environment

On the ground



Meetings with the partnership

These include The Mersey Forest Steering and Working Groups and annual one-to-ones between the director of The Mersey Forest and local authorities.



Events

These include professional events such as conferences, lectures and presentations, and events for the general public such as the Risley Moss Green Safari.



Signage

Signage on roads and at sites gives people a notion of locality - The Mersey Forest is a place, not just a partnership.



Sponsorship of business

with successful local companies

and environmental awards These awards raise our profile among the business community and make connections



Photography and video content

We use professional photography and video content to visually display the impact of our work on the ground.

- Project a leading image both of The Mersey
 Forest and of our individual projects. Through
 our modern and consistently applied visual
 branding and our timely communications on
 key issues we can position ourselves as a leader
 and influence key local and national decisionmakers.
- 10.3 We take a coordinated and planned approach to achieving these aims through our communications strategy and our annual and monthly plans which set out upcoming campaigns and news stories. Resources such as our visual identity guidelines⁷⁴ and Book of Messages⁷⁵, which contains key facts and useful descriptions of our work, are also provided to help all partners to communicate about The Mersey Forest clearly and consistently, as does our website and The Mersey Forest Plan itself.
- 10.4 Each audience will have their own interests and ways of finding out about The Mersey Forest, and therefore we will use different methods of communication (see diagram) and tailor the message for each audience.

- 10.5 The Mersey Forest team measures the progress towards our aims through a range of metrics. These include our regular public awareness surveys, senior decision-maker interviews, website analytics, press coverage and newsletter readership figures. Our public awareness survey in 2010 found that 45% of local residents had heard of The Mersey Forest and 93% supported the idea of having a Community Forest in their area⁷⁶.
- 10.6 It is important that everyone involved in the delivery of The Mersey Forest Plan takes opportunities to promote and communicate the work, achievements and benefits of The Mersey Forest as widely as possible, both within their own organisations and networks and further afield.

Related policies:


- 1. Partnership
- 2. Communities
- 3. Landowners
- 6. Strategie
- 7. Funding

Related case studies:

- 2. Sefton Coast
- 5. GRaBS
- 6. Forest School

.

Case study: GRaBS



Through the GRaBS (Green and Blue Space Adaptation for Urban Areas and Eco-Town) project, we worked with European partners to integrate climate change adaptation into planning and development. The Mersey Forest created a suite of resources, aimed at professionals and communities, drawing upon the latest evidence and research. The tools are being used to inform strategies, plans, policies, programmes and initiatives in the North West of England and beyond.

The seven key resources developed include a guidance document with recommended green infrastructure actions to combat climate change. This is underpinned by an

evidence base and report, summarising key findings such as how green infrastructure keeps urban areas cool, helps wildlife adapt, and reduces flooding. A mapping tool was developed to assess potential risks and vulnerabilities to climate change, whilst training materials were created to engage communities on the topic, and a toolkit to enable a "green infrastructure score" and potential interventions to be determined for new developments. Finally, online STAR tools test the impact of different greening, development, and climate scenarios on surface temperatures and runoff.

University of Manchester Centre for Construction and Innovation, TEP CLASP, Liverpool City Council EU Interreg IVC GRaBS partnership led by the Town and Country Planning Association NWDA North West Climate Change Partnership Community Forests Northwest (now Community Forest Trust)

Related policies:

6. Strategie

9. Researci

15. Water

Read the full case study: merseyforest.org.uk/grabs

Case study: Forest School



Forest School enables children to have their lessons, explore natural play, gain basic practical skills, and learn about the environment in a woodland setting. Since 2009, we have worked with schools and others to adapt woodland sites for Forest School sessions, capacity-build through accredited training, and coordinate communication between practitioners. We have also contributed to the evidence base by conducting research, alongside the practical delivery of sessions, into the experience and benefits of Forest School for pupils, teachers and parents.

One of the first schools in The Mersey Forest to benefit was Windmill Hill Primary School in Halton. Having helped the school to create woodland in their grounds in 1994, in 2009 we then helped the school to manage the woodland, boosting wildlife and making the site suitable for outdoor lessons. We began leading Forest School sessions with Year 4 and 5 pupils, while mentoring staff and encouraging them to undertake their own Forest School training. The school now regularly runs sessions independently and continues to manage its now maturing woodland.

Partners and funders include:

The Big Tree Plant Access to Nature (Big Lottery and Natural England) Cory Environmental Trust Forest School Initiative Lancashire Liverpool John Moores University Norwood Primary School, Windmill Hill Primary School, Widnes Tennis Academy INEOS ChlorVinyls Natural England

Sefton Council Cheshire Wildlife TrustEU Objective One Natural England Big Lottery Fund EU Interreg IVB

Related policies:

2. Communities

10.Communicatio

13. Wildlife
17. Health
18. Education

Read the full case study:

merseyforest.org.uk/ forestschool



Why

Our vision is to get 'more from trees'. To do this, we try to achieve multiple benefits from tree and woodland planting, management and other activities. The policies in this section set out some of these benefits. They are not presented in order of priority and are interconnected to each other. Indeed, often the best results are achieved from projects which combine the benefits in innovative ways.

This is the basis of green infrastructure; "our life support system – the network of natural environmental components and green and blue spaces that lie within and between our cities, towns and villages, which provide multiple social, economic and environmental benefits" 77. We use green infrastructure mapping (see policy 9) to help target tree and woodland planting and management activities to where they are most needed.

Policies

- 11. The economy and tourism 46
- 12. Woodfuel, timber and forest industries 48
- 13. Wildlife, biodiversity and ecosystems 50
- 14. Climate change 52
- 15. Flood alleviation and water management 54
- 16. Access, recreation and sustainable travel 56
- 17. Health and wellbeing 58
- 18. Natural play and education 60
- 19. Life-long learning, training, skills and jobs 62
- 20. Culture, heritage and landscape 64

Case studies

- 7. Natural Choices 66
- 8. Natural Play at Euclid Park 67

The economy and tourism

We will ensure that new planting and woodland management makes a significant contribution to strengthening the local economy through: creating attractive settings for housing and businesses; enhancing transport corridors and gateways; enhancing tourist settings and creating new visitor attractions such as the Forest Parks; facilitating landscape enhancement as part of economic development initiatives; and providing multiple benefits and a range of ecosystem services.

11.1 The Mersey Forest makes an important contribution to the economic development of Merseyside and North Cheshire. Our 'more from trees' vision seeks to revitalise a woodland culture, and bring economic and social benefits through our transformed environment, making it one of the best places in the country to live. The economic benefits of trees and woodlands are consistently undervalued in decision making78; there is an economic dimension, although not necessarily a market value, to all of the Why policies set out in The Mersey Forest Plan.

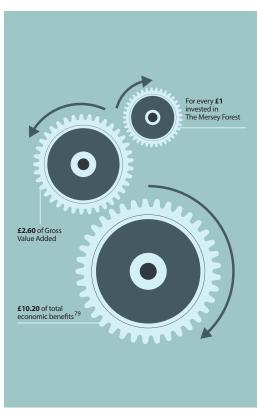
11.2 Trees and woodlands play an important role in job creation. Some jobs within the forestry sector are directly related to trees and woodlands, including commercial forestry and social enterprises, and jobs relating to tree growing and nurseries, planting and management, wood processing and the creation of marketable products, and in recreation and tourism. Other jobs are supported indirectly by 'setting the scene for growth' - providing an attractive setting for people and businesses. An attractive environment has a catalytic effect on local economic regeneration, encouraging investment, helping to attract and retain businesses, industries, entrepreneurs, and a skilled workforce, and leading to further improvements. Businesses also benefit from a happier and more productive

workforce. A community woodland on the former









How trees bring economic benefits The economy Access, recreation and tourism and sustainable travel Linking people to employment sites Setting the scene for growth attracting businesses, a workforce and visitors, increasing labour productivity Health and wellbeing Woodfuel, timber and forest industries Reducing costs to the Natural Health Providing materials to Natural play and education make marketable products Improving educational attainment Wildlife, biodiversity instilling transferable skills and ecosystems Life-long learning, training, Providing services such as clean air, water, fuel, materials, skills and jobs climate and flood regulation Creating jobs directly in forestry sector and indirectly by attracting Climate change businesses, helping people enter the employment market Through market value for carbon, increased resilience and reduced impacts, risk and associated costs Culture, heritage and landscape Flood alleviation and water management Creating an attractive setting for people to live, work, visit and invest Reducing flood damage and water treatment costs

colliery site at Colliers Moss in St.Helens directly enhanced property values by £15 million, and provided the setting for new development to the value of £75 million⁸⁰. A greener environment commands increased house, land and rental prices, and decreased sales times, and in urban areas access to private outside or green public space is one of eight key features that people expect from their homes⁸¹.

- 11.3 A good impression is created through the improved appearance of key transport corridors, gateways, and town centres, and by regenerating derelict sites. In The Mersey Forest, trees and woodlands have been planted on a range of sites, including derelict land, employment sites, land associated with new development, and along transport corridors. Planting along transport corridors also helps with noise abatement⁸², can complement traffic calming measures, provides linear corridors for wildlife, and helps improve air quality⁸³.
- 11.4 Woodlands can be a green tourism attraction in their own right a place for outdoor recreation and leisure activities and can enhance existing tourist attractions. In The Mersey Forest, a new generation of Forest Parks is creating infrastructure, bringing visitors, and providing opportunities for local businesses to develop and grow.

- 11.5 The economic development of the area is supported by two Local Enterprise Partnerships for Liverpool City Region and Cheshire and Warrington. Liverpool City Region has a focus on low carbon, knowledge and visitor economies, along with the port⁸⁴. Cheshire and Warrington priorities include a skilled and productive workforce, business investment, infrastructure and connectivity, the rural economy, promoting the area, low carbon, worklessness, and flood risk⁸⁵.
- 11.6 We seek to influence strategic partnerships such as the Local Economic Partnerships. This puts us in a good position to deliver locally on strategic initiatives such as Atlantic Gateway / Adapting the Landscape. We also work with a wide range of partners including the private sector, economic decision makers, and non-environmental sectors, to improve understanding of the economic benefits and ecosystem services provided by green infrastructure. We will demonstrate the importance of investing in, and thereby secure funding for, tree and woodland planting and management. This helps to better link the 'buyers' of ecosystems services with the landowners who are the 'providers' of the services. The Mersey Forest team will use and develop tools, such as the Green Infrastructure Valuation Toolkit⁸⁶, which helps put an economic value on investments.

Related policies:

- 1. Partnership
- . Strategies
- 12. Timber
- 16. Recreation
- 19. Jobs
- 20. Culture

Related case studies:

- 1. Bold Forest Park
- 2. Sefton Coast
- 3. Green Streets

Woodfuel, timber and forest industries

PERCENT OF
TIMBER IN THE
UK IS IMPORTED.87
THERE IS A BIG
OPPORTUNITY TO
EXPAND LOCAL
PRODUCTION

We will design and manage woodlands, wherever possible, to produce woodfuel and high quality timber. Local production and consumption of traditional and innovative products will be encouraged through marketing, promotion, advice and support. This will support the transition to a low carbon economy and local jobs.

12.1 There is significant potential within The Mersey Forest to create thriving, innovative and entrepreneurial woodfuel, timber and forest industries. This benefits the local economy and jobs, helps reduce greenhouse gas emissions, supports the transition to a low carbon economy, and creates a new woodland culture.

12.2 The manufacture of materials, particularly those used in construction, has high greenhouse gas emissions. Timber and wood can replace energy intensive materials such as concrete and steel⁸⁸ and the wood in the buildings also becomes a carbon store in its own right. In 2009 wood-based materials in the UK housing stock stored 19 million tonnes of carbon and, if the market grows at its current rate, an additional 10 million tonnes will be stored by 2019⁸⁹. Locally grown products can help reduce global deforestation and transportation, with its associated carbon emissions.

Related policies:

- 3. Landowners
- 5. Management
- 11. Economy
- 14 Climata
- 19. Jobs
- 20. Culture

Related case studies:

- 2. Sefton Coast
- 4. Wood Allotmen

12.3 Woodfuel or biomass is a low carbon energy source which reduces our reliance on fossil fuels, helping to meet the UK's carbon reduction and renewable energy targets⁹⁰. Using local woodfuel for heating is one of the most costeffective and resource efficient ways of decreasing UK greenhouse gas emissions⁹¹, especially in properties which are not on the mains gas grid⁹². Under-managed woodlands are a potential woodfuel resource; in The Mersey Forest 100,000 m³ of timber and biomass could be sustainably harvested per year⁹³.

12.4 We recognise that not all woodlands are suitable for commercial forestry and that other benefits may be more desirable in some cases.

However, The Mersey Forest team work with landowners to maximise the income opportunities from timber products and improve the commercial potential of their trees. This could be through the sale of logs and timber as a result of ongoing woodland management. We will encourage forestry-related social enterprises.

12.5 We work with a range of partners, including other woodland initiatives, to remove barriers and create conditions for a viable and self sufficient forest industry, developing both markets and supply chains. This includes advising and training woodland owners and businesses, encouraging local products (e.g. through public procurement), supporting timber use and woodfuel heating in public buildings, encouraging supportive policies, and ensuring that value-added processing is carried out locally. We promote financial packages, such as the Renewable Heat Incentive, which stimulate demand for biomass. The Mersey Forest team created a Renewable Heat Incentive calculator and toolkit to enable the easy deployment of biomass heating systems within the public sector94.

12.6 We encourage woodland management to support long term tree and woodland health and resilience, which is important in relation to pests and diseases which affect commercial forestry species. All management activities are in accordance with the UK Forestry Standard⁹⁵, which is a government endorsed reference standard for the planning, design and management of forests to ensure sustainability. It sets out legal and good practice requirements, with specific guidelines relating to biodiversity, climate change, the historic environment, landscape, people, soil, and water.



Wildlife, biodiversity and ecosystems

We will ensure that the natural regeneration, planting and management of trees, woodlands and associated habitats has a positive impact on biodiversity, complementing other important habitats. Ecological networks will be maintained, enhanced, repaired and created to allow species to move. In some instances, for example where a site has a statutory designation or is a Local Wildlife Site for a different habitat, planting is likely to be inappropriate.









- 13.1 The beauty and diversity of the natural environment inspires us, enriches our lives, and boosts our health and happiness. In fact, nature provides the essentials of life clean air and water, food, fuel and raw materials, climate regulation, and flood amelioration. These benefits are increasingly referred to as ecosystem services⁹⁶ or green infrastructure benefits⁹⁷.
- 13.2 But wildlife is under pressure from habitat loss, fragmentation, degradation, and climate change. The Lawton Report used four words to describe what we need to do to enhance the resilience and coherence of our ecological networks: more, bigger, better, and joined⁹⁸. The Natural Environment White Paper sets out ambitions for protecting and improving our natural environment⁹⁹.
- 13.3 Not all woodlands are the same. Within The Mersey Forest, Local Biodiversity Action Plans for Cheshire and North Merseyside identify the most important woodland habitats including lowland mixed broad-leaves / deciduous woodland, wet woodland, lowland wood-pasture and parkland, traditional orchards, hedgerows, conifers, urban

- trees, and urban green infrastructure; and associated species including bluebell, black poplar, red squirrel, song thrush, water vole, dune helleborine, urban birds, and invertebrates¹⁰⁰. Ancient woodland is the richest in wildlife, with more threatened species than any other UK habitat¹⁰¹. Its area has declined and now covers only 2.6% of England¹⁰² and 0.4% of The Mersey Forest¹⁰³. It is irreplaceable and will be safeguarded along with veteran trees.
- 13.4 We will plant trees and woodlands as buffers to existing woodlands and to connect them into coherent networks to help wildlife move in response to climate change and to avoid local extinctions. Hedgerows and hedgerow trees will provide habitats for farmland birds and, along with street trees, will form connectivity features. We will increase urban tree cover, making more wildlife friendly places, bringing people into contact with wildlife, and fostering a greater appreciation of the natural environment. We will encourage landowners to plant species that provide shelter and food for wildlife, such as native species, pollen and nectar rich trees which are important for pollinating insects, and fruit and berry trees,









bearing in mind that other considerations are also important. We will encourage natural regeneration and provenance of trees and seeds to create more ecologically rich and genetically diverse woodlands, which may be more resilient to pests and disease. We will improve the management of existing woodlands for wildlife, leaving deadwood on site for insects, fungi, mosses and lichens, and paying attention to the spaces beneath and between the trees. For example, the Bluebell Recovery project helps to re-establish native bluebells in our woodlands¹⁰⁴.

woodlands to complement other important habitats, such as grasslands and wetlands. In some instances, for example where a site has a statutory designation or is a Local Wildlife Site for a different habitat, this may mean planting is inappropriate (the Where policies set out some of these). We will also create associated habitats, such as wildflower meadows, ponds, wetlands, and hedgerows. For example, the Bumblebee Haven project created bee-friendly wildflower meadows with volunteers in Liverpool¹⁰⁵.

13.6 Owned by the Woodland Trust, Wheeldon Copse in Alvanley, Cheshire, is an exemplar of tree planting in combination with wildflowers. It was established using an experimental approach developed by Landlife, who are based at The National Wildflower Centre within The Mersey Forest. Woodland wildflower seeds were sown on inverted soil prior to any trees being planted. The soil inversion turns the weed free and lower fertility subsoil over the nutrient-enriched and weedy topsoil. This buries the weed seed bank, reduces competition for moisture, and makes the topsoil only accessible to trees. This encourages deeper rooting of the trees and improves establishment and growth rates; producing more robust plantations that are better able to

withstand gales and droughts. The low fertility subsoil provides the ideal growing medium for wildflowers, free of weed competition¹⁰⁶.

13.7 We will take care with regard to species which may be impacted by planting and management, including those listed on the Red List and UK and local priorities¹⁰⁷. For example, we have policies relating to the Red Squirrel Stronghold in Sefton¹⁰⁸, and there are outlying populations in Knowsley, St. Helens, and Liverpool, as well as a sighting in Warrington. Permanent grasslands and arable fields in parts of Sefton, north Knowsley and St.Helens are important for pink-footed geese, who feed away from trees and roads. Planting near to ponds is desirable in some instances to link them and create habitats for amphibians, invertebrates and ground nesting birds; in others it is inappropriate, such as where they contain great crested newts. Limited willow and alder planting is a food source for water voles but too many trees may result in habitat loss, however willow thickets in damp places can support willow tits which have suffered recent declines. And tree planting can support hare populations, but not if it impacts on large species rich grassland areas or forms a barrier to movements.

management is undertaken in accordance with the UK Forestry Standard, which has specific guidelines relating to biodiversity 109. This ensures that we meet legal requirements and follow good practice, including relating to protected and priority habitats and species. We will undertake assessments on a site by site basis, informed by Local Biodiversity Action Plans, Liverpool City Region Ecological Framework 110, Cheshire West and Chester's ECOnet project 1111, and Local Nature Partnerships for the Cheshire Region and Liverpool City Region 1112.







Related policies:

- 4. Plantin
- 5. Management
- 14. Climate
- 15. Water
- 18. Education
- 19. Jobs

Related case studies:

- 2. Sefton Coast
- 3. Green Streets
- 8. Natural Play

Climate change

7KW
THE COOLING
PROVIDED BY
INDIVIDUAL TREES
- EQUIVALENT
TO TWO AIR
CONDITIONING
UNITS¹¹³

We will safeguard, plant and manage trees and woodlands for their role in climate change mitigation, adaptation, and resilience – such as providing urban cooling, carbon storage, flood alleviation and water management, helping wildlife adapt, low carbon fuels and products, sustainable travel routes, and outdoor recreation opportunities. We will design, plant and manage them to increase their resilience to potential climate change impacts, such as changing pests and diseases.

14.1 Climate change is a significant threat to our social wellbeing and economic future, with impacts felt locally as well as globally¹¹⁵. We are likely to experience warmer and wetter winters, hotter and drier summers, and more extreme weather such heatwaves, heavy rain, flooding and droughts¹¹⁶. This will present risks and opportunities for business, health and wellbeing, buildings and infrastructure, agriculture and forestry, and the natural environment¹¹⁷.

14.2 Trees and woodlands will be affected by changes in climate, but there is also a clear need for more trees and woodland to combat climate change. They both remove and reduce carbon dioxide in the atmosphere (known as mitigation) and help us adapt to likely changes¹¹⁸. The activities of The Mersey Forest will deliver local action on climate change, in keeping with local authority climate change plans, the North West Climate Change Partnership¹¹⁹, and the National Adaptation Programme¹²⁰.

14.3 Woodland creation is a highly cost-effective and achievable way to reduce carbon dioxide when compared to other sectors¹²¹. Trees and

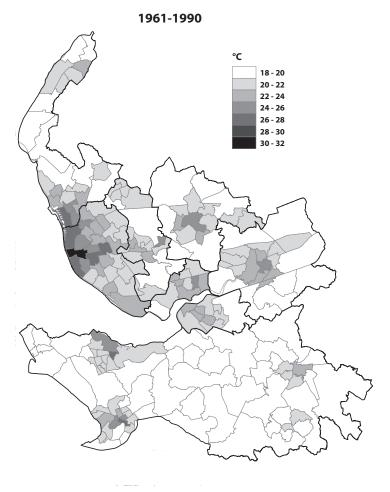
woodlands store carbon in their wood and soils, provide a low carbon energy source in the form of woodfuel, and low carbon (and carbon storing) materials in the form of timber and wood products. They can also contribute to a reduced need to travel by car, by providing greener, more attractive and sustainable walking and cycling routes and accessible local recreation areas.

14.4 Trees and woodlands help us to adapt to likely changes in climate. Heatwaves will mean that urban areas in particular become increasingly uncomfortable, with vulnerable members of society feeling the impacts most¹²². In 2006, 60 extra deaths (a 15% increase) were recorded in the North West of England as a result of a heatwave¹²³. And climate models suggest that the extreme temperatures of the 2003 heatwave, which claimed more than 35,000 lives across Europe, may seem normal by the middle of the century and cool by the end¹²⁴. Increased tree planting will provide shade and evaporative cooling that help to keep neighbourhoods cooler¹²⁵ (see figure), and ensure that towns and cities continue to be healthy, comfortable, and attractive places to live, work, visit and invest.

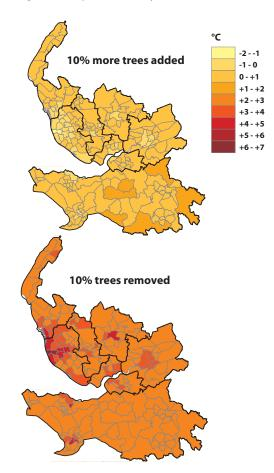
1.3

TONNES OF CARBON WILL BE STORED BY THE EXISTING WOODLANDS IN THE MERSEY FOREST OVER AN 80-YEAR PERIOD¹¹⁴

Maximum surface temperatures on a hot summer's day



Change in temperatures by 2041-2060 if:



Mapped at the ward level, the 50% probability level and the 2050s High emissions scenario 126

Crown Copyright and database right 2013 Ordnance Survey 100031461

14.5 Additional trees and woodlands will also help to control rainwater runoff and help manage flooding, provide more and better connected habitats to help other species to move to new 'climate spaces' ¹²⁷, provide a resilient outdoor recreation and visitor resource taking advantage of warmer weather ¹²⁸, and help to stabilise soils and reduce erosion ¹²⁹. Some native tree planting can be appropriate around water bodies and courses (guided by local circumstances and priority species) to provide a mixture of shaded and lightly shaded habitats, helping to reduce the effects of increased temperatures on wildlife.

14.6 Tree and woodland planting and management will be undertaken in accordance with the UK Forestry Standard, which has specific guidelines relating to climate change¹³⁰. This ensures that we meet all legal requirements and follow good practice. We will also continue to refine how we design, plant, and manage trees and woodlands so that they can withstand and thrive in future climates and continue to provide the many benefits we want from them. This will include addressing issues of a changing planting and longer growing season, future pests and

diseases, ensuring an adequate water supply so that they can continue to provide evaporative cooling during droughts, and methods to promote good root growth to withstand storms (such as natural regeneration and soil inversion where this is possible). The Mersey Forest is "climate twinned" with community forest partners, Pays de Redon, in North West France, an area whose current climate is similar to that projected for The Mersey Forest by 2041-2060¹³¹. This allows us to consider how we may modify tree and woodland management to cope with future changes.

14.7 We will also promote the benefits of trees and woodlands in a changing climate, and encourage their creation for this purpose, including through the Woodland Carbon Code¹³², which a voluntary framework for financing the carbon benefits of new woodlands.

Related policies:

- 11. Economy
- 12. Timber
- 13. Wildlife
- 15. Water
- 16. Recreation
- 17. Health
- 2. Sefton Coast
- 3. Green Streets
- 5. GRaBS

Flood alleviation and water management

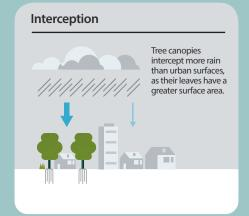
We will ensure that the planting and management of trees and woodlands contributes to Water Framework Directive objectives and to a whole catchment approach, helping reduce river and surface water flooding, which is particularly important in a changing climate, and maintain water quantity and quality. We will work with approving bodies to better integrate trees and woodlands within the design of sustainable drainage systems.

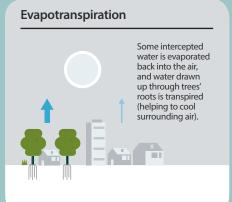
80,000
THE NUMBER
OF HOMES AND
BUSINESSES
AT RISK FROM
FLOODING IN THE
MERSEY
FOREST¹³³

15.1 Water is a vital natural resource and trees and woodlands have a close relationship with it. They obviously rely on a water supply to grow and transpire, but they also play an important role in managing water quality and quantity issues.

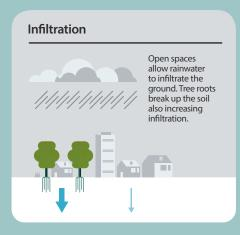
- experience more rain in winter, less rain in summer, and more heavy rainfall events¹³⁴. This could lead to a mixture of low and high river flows, poor water quality, drought, and increased flooding from rivers, surface water and overwhelmed drains. This has a significant impact on people and businesses. 147,000 properties in the North West of England are currently at risk from river and coastal flooding, and damages to businesses are, on average, £43m per year; with climate change, this could increase by 223% to £138m per year¹³⁵. Flooding also impacts on people's health and wellbeing.
- 15.3 Trees and woodlands help with flood alleviation (see figure), by reducing both the volume and the speed of rainwater runoff, resulting in less frequent flooding and lower levels of peak water flows. Tree canopies intercept rainwater and temporarily store it on their leaves and branches, where it drips to the ground at
- a slower rate or is evaporated back into the atmosphere. Tree roots break up the soil, allowing water to infiltrate into the ground rather than running straight into watercourses or drains. This is especially important in breaking up compacted farmland and urban soils. Woodlands also have a rough ground surface, consisting of a diverse mixture of trees, shrubs, other vegetation, and woody debris. This acts as a partial barrier and slows down the flow of water. Water storage can be further enhanced through the restoration and creation of other habitats such as wetlands, ponds and other features such as woody dams, which are also good for wildlife. Forests in floodplains and near to rivers (riparian woodland) allow the river to spread out over its natural floodplain, retaining water and slowing its progression downstream. Native tree planting along water courses also stabilises soils, reduces erosion and provides shade for aquatic wildlife.
- 15.4 Trees and woodlands can also help to improve water quality. Poor water quality is a significant issue which leads to increased water treatment costs, and has impacts for wildlife, and water-based recreation and tourism. Trees and woodlands take up nutrients and pollution as they grow, and help to stabilise soils and trap sediments, thereby reducing the amount

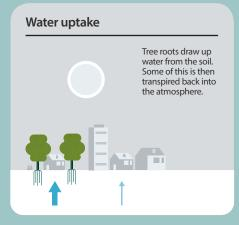
HOW TREES CAN HELP REDUCE FLOODING













of pollution and sediment in water courses and drains. They can help to reduce urban diffuse pollution. In addition, by reducing the volume of runoff into drains there is less water that needs to be treated, saving on costs, and there is a lower frequency of combined sewer overflows, where overwhelmed drains discharge a combination of storm water and domestic sewage waste water into water courses. In addition, some native tree planting can be appropriate around water bodies and courses (guided by local circumstances and priority species) to provide a mixture of shaded and lightly shaded habitats, helping to reduce the effects of increased temperatures on wildlife.

15.5 We will work with partners to ensure that tree and woodland planting, and soft engineering approaches, complement wider approaches to flood and water management, help to achieve Water Framework Directive objectives, and contribute to whole catchment approaches. We will work in partnership with the Environment Agency, Lead Local Flood Authorities, the North West Climate Change Partnership, and other organisations delivering catchment restoration projects in the Mersey Estuary, Weaver Gowy, Alt Crossens, and Dee catchments – which all are partially within The Mersey Forest. This will include better integrating the use of trees and woodlands

in sustainable drainage systems, by working with the Sustainable Drainage Approving Bodies. We will incorporate the role of trees and woodlands in a range of water-related policies such as Local Flood Risk Management Strategies, Strategic Flood Risk Assessments, River Basin Management Plans, Catchment Flood Management Plans, Catchment Abstraction Management Strategies, Integrated Coastal Zone Management, and Shoreline Management Plans. We will also investigate how Urban Watershed Forestry as an approach can support Surface Water Management Plans.

15.6 Tree and woodland planting and management will be undertaken in accordance with the UK Forestry Standard, which has specific guidelines relating to water¹³⁶. This ensures that we meet all legal requirements and follow good practice, and limits any negative impact that they may have on water quality and quantity (e.g. through the use of fertilisers or pesticides, different harvesting regimes, etc). We will also explore sustainable approaches to ensuring a continued supply of water for irrigating urban trees during droughts, so that they remain healthy and provide important evaporative cooling during the hot, dry periods when it is needed most.

Related policies:

1. Partnership

13. Wildlife

14. Climate

Related case studies:

3. Green Streets

5. GRaBS

Access, recreation and sustainable travel

We will increase access, recreation, and sustainable travel opportunities for all by creating publicly accessible woodland, improving access both to and within woodlands, creating multi-use greenways, linking town and country, using tree lined streets to complement rights of way, and planting trees along transport corridors. We will promote the use of walking, cycling, and public transport to reach woodlands.







Photos by McCoy Wynne

- 16.1 Increased opportunities for access to and recreation within woodlands, and for green sustainable travel routes, is especially important near to where people live and work, as it can help to boost health and wellbeing and the local economy. It is also important in a changing climate as anticipated hotter summers may make outdoors recreation and tourism increasingly desirable.
- 16.2 The maturing woodland resource of The Mersey Forest provides significant opportunities for access and recreation, and we will work to realise these opportunities wherever possible within existing and new woodlands.
- 16.3 Where appropriate, we aim to provide access and recreation opportunities for all disabled and able-bodied, old and young, from different ethnic and socio-economic groups. And for a variety of uses from tranquil places to sit quietly, relax and observe nature, to more active pursuits such as orienteering, mountain biking and cycling, horse-riding, rambling, walking the dog, foraging for wild foods, fitness trails, archery, and guided nature walks, and including opportunities

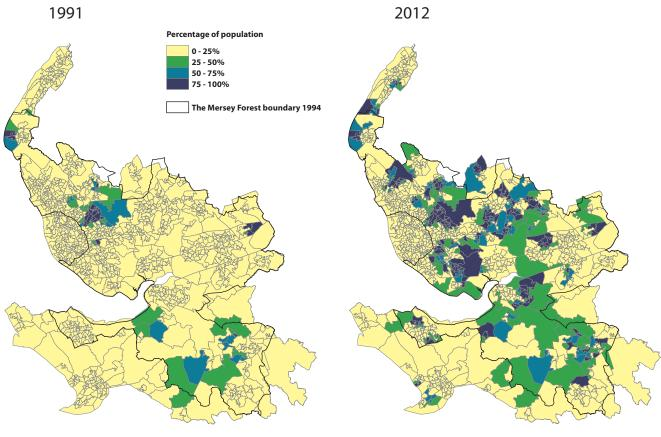
for natural play, education, and life-long learning. We work with partners to ensure that public access is well managed, and to discourage anti-social uses of woodland. New tree planting around sports pitches and golf courses can improve the landscape setting for these activities.

"JUST A FEW MINUTES

AWAY FROM MY FRONT DOOR AND YOU ARE

- 16.4 Accessible woodlands help to create a new woodland culture, providing places for people to meet each other, connect to nature and to their local environment, building neighbourhood pride and community cohesion, and helping to reduce crime and make people feel safer. Well designed and managed, safe, and convivial woodlands encourage people to use them more. We work with Friends of the Woodlands groups to help them to hold events to encourage more people to enjoy their woodlands.
- 16.5 The Woodland Trust's Woodland Access Standard aspires that everyone should live within 500m of an accessible woodland of at least 2ha, and within 4km of one of at least 20ha. Since the outset of The Mersey Forest, there has been a significant increase in the percentage of the population for whom these two aspirations are

Woodland Access Standard - percentage of population living within both (a) 500m of an accessible woodland of at least 2ha; and (b) 4km of one that is at least 20ha¹³⁸



Crown Copyright and database right 2013 Ordnance Survey 100031461

met (see figure). In 2012, the first aspiration is met for 23% of the population of The Mersey Forest, whereas the second aspiration is met for 77%. This means that access to woodland is higher within The Mersey Forest than in England as a whole, where, in 2009, the first aspiration was met for 15% of the population and the second for 63%¹³⁹. Further, if all of the existing woodland in The Mersey Forest were to be made accessible, then the aspirations would be met for 51% and 93% of the population, respectively. It is clear, therefore, that even within The Mersey Forest there is a need to both create access in existing woodlands and to plant new accessible woodlands in order to meet these aspirations.

16.6 We help improve local access routes and contribute to the development of longer strategic routes across local authority boundaries (which can link to the national trails network). We work with partners to create green, tree-lined, attractive, safe, and well sign-posted walking, cycling and horse-riding routes for recreation, to encourage people to travel less by car and choose more sustainable, climate-friendly, and healthy alternatives. These routes are both off-road and

on tree-lined streets. They connect green spaces and woodlands, public rights of way, places where people live and work, strategic recreation routes, the town with the country, and provide circular routes. Tree-lined routes and linear woodlands provide shade and shelter for people walking and cycling, improve air quality¹⁴⁰, help with noise abatement 141 and complement traffic calming measures, help to connect patches of woodland and green spaces together which is beneficial to wildlife, and make the routes more attractive, thereby encouraging people to use them more. We will work with the transport sector to plant trees and other habitats along transport corridors 142. This supports the Merseyside TravelWise campaign to promote walking, cycling, and public transport¹⁴³.

16.7 The Discover The Mersey Forest website 144 holds information on accessible local woodlands, and ideas, free maps and directions for walks, cycle rides, and horse riding routes. Since it was launched in 2008, over 18,000 'route packs' have been downloaded. Members of the public can send in their suggestions for new routes.

Related policies:

- 2 Communities
- 11. Economy
- 17. Health
- 18. Education
- 19. Jobs
- 20. Culture

Related case studies:

- 1. Bold Forest Park
- 4. Wood Allotments
- 8. Natural Play

Health and wellbeing

We will promote the health and wellbeing benefits of trees and woodlands, for individual health as well as the wider wellbeing of our communities. We will make use of the maturing woodland resource to support the five ways to wellbeing. We will work with health professionals to maximise the use of woodlands, from increased day to day use, through to General Practitioner referrals.

"I SUFFER FROM ANXIETY AND DEPRESSION AND IT DID ME THE WORLD OF GOOD"

ATTENDEE AT A WOODLAND FUN DAY IN ST.HELENS¹⁴⁵

- 17.1 Trees and woodlands are vital for our physical and mental health and wellbeing. And healthier, happier people mean that there are reduced costs to the health care system and the wider economy. The annual cost of ill-health in Liverpool City Region is £2 billion¹⁴⁶.
- 17.2 Urban forests and green space provides: physical benefits associated with obesity, life expectancy, heart rate and blood pressure; attention and cognitive benefits associated with restoration, mood and self-esteem; physical activity benefits associated with use of trees and woods; self-reported benefits in terms of health and life satisfaction; and community cohesion benefits through social contact fostered by trees, woods and forests¹⁴⁷.
- 17.3 Trees can also help to improve air quality¹⁴⁸. Children living on tree-lined streets have been shown to have lower rates of asthma¹⁴⁹. The UK has one of the highest rates of childhood asthma in the world, affecting about 15% of children and those in lower socio-economic groups in urban areas in particular¹⁵⁰.
- 17.4 Whilst there is good evidence to show that greener environments support more active lifestyles, the evidence for a positive impact on mental health is even stronger¹⁵¹. Mental health problems are increasing: one in six adults have mental health problems at any one time. For half these people, the problem will last for more than a year, and one in four people will suffer some form of mental illness at some point in their lives¹⁵². This is estimated to cost the economy £23 billion a year in lost output¹⁵³. It has been suggested that "mental illness causes as much of the misery in Britain today as poverty does... it is our greatest hidden problem" ¹⁵⁴.
- 17.5 The health sector recognises the benefits of a greener environment as one of the wider determinants of health. For example, the Marmot Review highlights that green spaces improve public health and reduce health inequalities¹⁵⁵, guidance from the National Health Service recommends access to quality open spaces to promote physical activity¹⁵⁶, and locally ChaMPs (the Public Health Network for Cheshire and Merseyside) promotes greater use of the outdoor



environment and access to green spaces to improve public health¹⁵⁷. In addition, the annual Heatwave Plan for England lists trees and greening in the built environment as a long term action to minimise the health impact of heatwaves, which may increase in a changing climate¹⁵⁸.

- 17.6 The Mersey Forest has developed successful projects focussing on the health benefits of community woodlands, for example, The Natural Choices programme with Liverpool National Health Service and Access to Nature¹⁵⁹. Mapping of our green infrastructure resource helps us to target activities to areas within The Mersey Forest where they are most needed to tackle health inequalities.
- 17.7 We will continue to work with the health sector to increase tree cover around doctors surgeries, hospitals and health centres, provide information on local woodlands and activities to the public, and support the use, referral, and prescription of activities within woodlands our "Natural Health Service" as an alternative to, or in combination with, medication for both physical and mental health improvements.
- 17.8 Our activities will enable the five ways to wellbeing¹⁶⁰. These are day-to-day actions to improve wellbeing, which draw on a wealth of psychological literature and are recommended by the New Economics Foundation and the National Health Service:
- **1. Connect...** Accessible woodlands provide opportunities for social contact, bringing communities together through volunteering and

Friends of Woodlands Groups, making them better connected, more cohesive, and safer. Forest School lets children learn in an outdoor setting, and improves the way they interact with each other, their teachers and parents¹⁶¹.

- **2. Be active...** Accessible woodlands provide opportunities for physical activity, and green walking and cycling routes encourage healthier travel. Friends of the Woodlands Groups take part in practical and active management of their local woodlands. And Natural Play features help children to be active in a fun and inspiring way.
- **3. Take notice...** Trees and woodlands provide us with beautiful views and spaces to reflect, contemplate, unwind, be inspired, and watch the changing seasons. They let us connect with our culture and heritage, bring us into contact with nature, allow us to hear natural noises, and breathe cleaner air.
- **4. Keep learning...** Trees and woodlands provide opportunities for natural play, education, and lifelong learning.
- **5. Give...** There are many opportunities to get involved depending on time availability and abilities, by becoming a supporter of The Mersey Forest, attending events in local woodlands, joining a local Friends of the Woodlands Group and taking part in tree planting and woodland management activities, or arranging events to encourage others to get involved.

Related policies:

- 2. Communities
- 16. Recreation
- 18. Education
- 19. Jobs
- 20. Culture

Related case studies:

- 1. Bold Forest Park
- 7. Natural Choices
- 8. Natural Play

THE UK HAS
ONE OF THE
WORLD'S
HIGHEST RATES
OF CHILDHOOD
ASTHMA¹⁶²

CHILDREN LIVING ON TREE-LINED STREETS HAVE LOWER RATES OF ASTHMA¹⁶³

Natural play and education

CHILDREN
WHO SPEND
TIME LEARNING
IN NATURAL
ENVIRONMENTS
PERFORM BETTER
IN READING,
MATHEMATICS,
SCIENCE AND
SOCIAL STUDIES¹⁶⁴

We will work with the education sector, organisations and groups to: deliver opportunities for environmental education; develop and manage school grounds as attractive learning environments; support Forest School; encourage natural play initiatives in both school and non-school settings; increase accessibility to and educational interpretation of woodlands.

"I LEARNED
LOTS IN FOREST
SCHOOL. YOU
DON'T JUST
PLAY INSIDE,
YOU CAN PLAY
OUTSIDE. I
LEARNT HOW
TO TELL HOW
OLD A TREE IS"

CHILD AFTER ATTENDING A FOREST SCHOOL SESSION¹⁶⁵ 18.1 Lifestyle patterns and our connections with the natural environment are established at a young age¹⁶⁶. However, increasingly, children have less contact with nature, spend less time playing outdoors, play closer to home, and are more sedentary. This is coupled with a rise in childhood obesity. The phrase 'Nature Deficit Disorder' is used to describe the human costs of alienation from nature, among them: diminished use of the senses, attention difficulties, and higher rates of physical and emotional illnesses. Whilst this is not a recognised medical condition, it is useful shorthand for the current situation¹⁶⁷.

18.2 Reconnecting children with nature helps them to grow and develop, learn a range of transferable skills and risk taking, improves health and wellbeing, fosters a greater appreciation, respect and stewardship of the natural environment, and helps to create a new woodland culture where trees are part of our consciousness and everyday lives. This is especially important given the future challenges we face, including

climate change. In addition, as children connect with nature, they also increase their parents' environmental awareness.

18.3 The natural environment offers a great opportunity for active and natural play, as well as informal and formal learning and education opportunities. We will work with a broad range of organisations and groups to incorporate natural play components into accessible woodlands, parks, playgrounds, and school grounds; enabling children to explore and take risks in a fun setting. Components can include logs, boulders, water, trees and plants, dens and tree houses. We will also provide further educational and life-long learning opportunities through the provision of interpretation boards within woodlands, holding community events and supporting others, such as Friends of the Woodlands Groups, to host their own events, and through information on our website and our communications.



18.4 We work with the education sector to ensure that the benefits of trees and woodlands form part of a wider environmental education, increasing awareness of climate change and biodiversity issues. In particular, we will ensure that the most is made of trees and woodlands as a learning resource and to improve educational attainment. Through our school grounds improvement programme, we have worked with over a third of the schools in The Mersey Forest¹⁶⁸, helping them to access grants for tree planting, food growing, and to make their grounds vibrant, diverse, and fun learning environments. We involve the children in the changes made, whether that is taking part in tree planting, growing their own food, or picking fruit from their orchards. This empowers them, creates a sense of pride and ownership, and aids learning. The provision of shade trees within school grounds is increasingly important to help keep children cooler during the hotter summers anticipated with climate change, and tree planting can also complement sustainable drainage features to deal with surface water flooding issues.

18.5 The Mersey Forest team is active in promoting Forest School, a programme which gives children the chance to learn the National Curriculum and spend lesson time in the green outdoors. This helps to reconnect them with the natural environment and improve social skills and self-esteem. Forest School can be delivered to a range of participants from early years, to pupils with social, emotional and behavioural difficulties or special educational needs, and adults. Research by The Mersey Forest team highlights the benefits of Forest School to pupils, teachers and parents¹⁶⁸. The team coordinate the Forest School cluster group in Cheshire and works closely with other clusters. We help schools across our area to set themselves up to deliver Forest School – whether that is setting up their grounds so that they are suitable (not much woodland is needed!), linking schools with nearby suitable woodlands, or arranging training for teachers so that they can lead activities.

Related policies:

- 2. Communities
- 16. Recreation
- 7. Health
- 19. Jobs

Related case studies:

- 5. Forest School
- 8. Natural Play

Life-long learning, training, skills and jobs

We will work with the further education and training sectors and professional bodies to: deliver a wide range of opportunities for training and skills development, including through volunteering; provide training to those involved in the funding, planting, use and management of trees, woodlands and associated habitats; generate local employment through woodland creation, management, timber products and marketing.

THE
TRANSFORMED
INDUSTRIAL
WASTELANDS
ARE A
FANTASTIC
PLACE FOR
FAMILIES AND
CHILDREN TO
LEARN ABOUT
NATURE'

MEMBER OF THE PUBLIC ON BOLD COLLIERY WOODS¹⁷¹ 19.1 'Keeping learning' is one of the five ways to wellbeing, day-to-day actions recommended from a review of evidence by the New Economics Foundation¹⁷².

19.2 Trees and woodlands provide a setting for natural play and education, but also importantly for life-long learning, with informal opportunities for observation, as well as more formal opportunities provided through interpretation boards, events, volunteering in practical management activities, and dedicated skills and training sessions. This ongoing learning helps to create a new woodland culture, where trees are part of our consciousness and everyday lives.

19.3 Learning new skills is good in itself, and it can also help people to enter the employment market. For example, it could lead to jobs related to tree, woodland and green space management, or other jobs as a result of transferable skills learnt and increased confidence. This can be especially important for the young, people with learning difficulties, ex-offenders, and people who are not

in education, employment or training. We support organisations who are involved in delivering lifelong learning and training, for example through the use of Intermediate Labour Market teams. This can mean that a landowner benefits by having their trees and woodlands managed by trainees.

19.4 As well as increasing skills and employability, trees and woodlands can have a positive impact on job creation in a number of ways. More trees and woodlands support and create jobs as they need to be planned, designed, grown, planted, and managed. More trees and woodlands also support a range businesses and industries - for example woodfuel, timber and forest based industries, and businesses relating to recreation, green tourism, and environmental education. Wherever possible, we try to use local contractors to carry out work, thereby supporting the local economy and helping to develop a woodland culture. A more attractive environment also has a catalytic effect on local economic regeneration, encouraging inward investment, attracting and retaining businesses, and creating more jobs in the process.



19.5 Around 9,000 people in The Mersey Forest are employed in forestry-related jobs. This includes 300 jobs in silviculture, 6,600 in processing and manufacturing, 600 in support activities and 1,500 in recreation and tourism¹⁷³.

19.6 We work with Friends of the Woodland Groups to arrange learning and training opportunities to suit their needs and help them to better manage their local woodlands. This can range from willow weaving and arts and crafts, to wildlife walks and identification skills, to writing management plans for their local woodlands and practical management skills such as coppicing, hedge laying, habitat and pond creation, and bird box building. There are also chances to learn transferable skills such as fund raising, organising and chairing meetings, running events, and book keeping; all of which can increase confidence and help people into employment. Training can increase the capability and capacity of voluntary groups, enabling them to play a much more active role in fund raising and developing social enterprises to secure the future of our trees and woodlands.

19.7 The Mersey Forest team also provide training opportunities (working alongside professional bodies where appropriate) for professionals,

landowners and managers, and education staff. For example, training has been provided on topics such as deer management, how to manage woodlands for woodfuel, and climate change adaptation for landscape professionals. We have also developed training materials on climate change adaptation for professionals to use with community groups. The team work closely with colleges and universities, engaging on research, but also in delivering guest lectures, working with students on projects, hosting student visits and placements, and providing advice on employment within the environmental sector.

19.8 The Mersey Forest team encourage wider idea sharing and debate on key issues amongst professionals in order to influence both policy and delivery, by coordinating and being involved in a range of partnerships and networks, including the North West Green Infrastructure Think Tank and Forum, the North West Forestry Framework, and the North West Climate Change Partnership. This includes discussion on topics such as changing forestry policy, the development of green infrastructure thinking, and climate change.

Related policies:

2. Communities

9. Research

11. Economy

17. Health

18. Education

Related case studies:

2. Sefton Coast

4. Wood Allotments

5. GRaBS

Culture, heritage and landscape

We will work towards a new culture around trees and woodlands, and their usefulness to society. This will include engaging communities by integrating landscape, heritage, and the arts into the design, planting and management of trees and woodlands.

20.1 "Human beings have by no means exploited the forests only materially; they have also plundered its trees in order to forge their fundamental etymologies, symbols, analogies, structures of thought, emblems of identity, concepts of continuity, and notions of system. From the family tree to the tree of knowledge, from the tree of life to the tree of memory, forests have provided an indispensable resource of symbolisation in the cultural evolution of mankind." ¹⁷⁵

.

20.2 The Independent Panel on Forestry Report calls for a revitalised woodland culture for the 21st century¹⁷⁶. This will involve government, local authorities, landowners, communities, and the public thinking, behaving, and engaging differently, so that woodlands and wood products are used and appreciated in everyday life. We will work towards this by delivering The Mersey Forest Plan and encouraging people to engage with, celebrate, and cherish local culture, arts, places, seasons, identity, communities, tradition, history, heritage, and landscape.

20.3 Landscape is about the relationship of people and place, combining our perception and aesthetic appreciation of many different and interacting components. These components can be natural (e.g. geology, landform, air and climate, soils, and flora and fauna) and cultural

(e.g. historical and current land use, settlements, enclosures, and other interventions)¹⁷⁷. Landscapes provide the setting for our daily lives and have inspired numerous artists and writers.

20.4 In terms of trees and woodlands, ancient semi-natural woodlands and veteran trees are important landscape, cultural and heritage features, providing a visual connection with the past. Ancient woodlands exist on sites that have been continually wooded since at least 1600. Their area has declined and become increasingly fragmented over the centuries, and now covers only 2.6% of England¹⁷⁸ and 0.4% of The Mersey Forest¹⁷⁹. These woodlands are irreplaceable and are very important for wildlife.

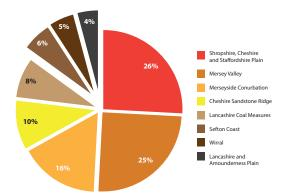
20.5 From its establishment, one of the main intentions of The Mersey Forest was to use tree and woodland planting and management to transform a largely post-industrial landscape, and to use this as a springboard for wider social, environmental, and economic regeneration. Any planting and management will be undertaken in accordance with the UK Forestry Standard, which has specific guidelines relating to the historic environment¹⁸⁰ and landscape¹⁸¹. This will ensure that we meet all legal requirements and follow good practice, and conform with the latest legislation such as the European Landscape Convention¹⁸².

THE OLDEST TREE IN THE **MERSEY FOREST** IS PROBABLY THE ALLERTON OAK, IN **CALDERSTONES** PARK IN LIVERPOOL. IT IS BELIEVED TO **BE OVER 1000** YEARS OLD. **ACCORDING TO** LEGEND THE ANCIENT LOCAL HUNDRED **COURT SAT BENEATH ITS BRANCHES.**¹⁷⁴



20.6 In line with the UK Forestry Standard, we will take careful consideration of and seek to enhance the existing landscape character, ensuring that important and valued views are maintained, and taking into account national, regional and local landscape character assessments. The Mersey Forest falls into eight National Character Areas¹⁸³, each of which has their own characteristics, profiles and opportunities. Our Where policies guide where we will plant and what is most appropriate in different locations – from areas where planting is inappropriate, to where new planting should be on a smaller scale such as hedgerow trees and copses, and locations where significant and larger scale woodlands could be planted. These have been developed with reference to landscape character assessments, and building on an early landscape character assessment undertaken in 1993 to inform the original Mersey Forest Plan¹⁸⁴.

National Character Areas in The Mersey Forest



20.7 Also in line with the UK Forestry Standard, we will take careful consideration of and seek to enhance the historic environment. This includes not damaging any Scheduled Monuments, and designing and managing woodlands to take account of the historical character and cultural values of the landscape, it has policies relating to historic landscapes, battlefield sites, historic parks and gardens, and designed landscapes of historic interest.

20.8 Woodlands can provide a setting for cultural and arts events, concerts, festivals and celebrations. And landscape, culture, heritage, and the arts are important mechanisms to engage local people and communities with The Mersey Forest. For example, in 2008 we staged the 'Take a Bough' exhibition as part of Liverpool's European Capital of Culture year¹⁸⁵. This showcased furniture made by artists from the North West of England using timber grown in The Mersey Forest, highlighting the sustainability, versatility and beauty of our trees and woodlands. In the way that farmers' markets demonstrate that food can be purchased from local producers, the exhibition demonstrated that there are local solutions for wood and furniture. We will work closely with community artists, to integrate the arts into all aspects of the development and use of The Mersey Forest, and to encourage the use of timber products grown in The Mersey Forest by local artists.

Related policies:

1. Partnership

2. Communities

11. Economy

12. Timber

Related case studies:

1. Bold Forest Park

2. Sefton Coast

3. Green Streets

65%

OF PEOPLE IN
MERSEYSIDE
AND NORTH
CHESHIRE HAVE
NOTICED AN
IMPROVEMENT
IN THEIR LOCAL
LANDSCAPE
THANKS TO
WORK OF
THE MERSEY
FOREST¹⁸⁶

Case study: Natural Choices



The Natural Choices for Health and Wellbeing programme provided 38 community groups with a total of almost £300,000 to improve people's health through use of the natural environment. Projects ranged from people with learning disabilities learning to grow fresh fruit and vegetables, to volunteers helping visually impaired people enjoy walking and tandem cycling in the city's green spaces, and adults with mental health issues using Liverpool's parks as inspiration for creative writing.

Natural Choices was organised by The Mersey Forest and was both hugely popular and heavily over-subscribed. Liverpool's Green Infrastructure Strategy, commissioned by the Council and Primary Care Trust, was used to identify projects which were located in areas with significant health needs and little green space. In this way, the programme was able to target the funding to areas where it would have the biggest impact and address the health and green space inequalities highlighted by the strategy. By the end of the programme an 18% increase in health and wellbeing was reported by the participants.

Partners and funders include:

Liverpool Primary Care Trust Liverpool City Council Community groups

Related policies:

1. Partnership

2. Communities

6. Strategies


.

17. Health

Read the full case study:

merseyforest.org.uk/naturalchoices

Case study: Natural Play in Euclid Park



The Mersey Forest is developing natural play areas in green spaces across our area, reconnecting children with the environment and boosting their wellbeing. A great success to date has been the renovation of Euclid Park in Grappenhall, Warrington. This project has breathed life into an under-used park, previously described by residents as "not very interesting", which had an uninspiring play area and a lack of accessible pathways. Working to champion natural play, Grappenhall and Thelwall Parish Council and The Mersey Forest have transformed the park into a natural wonderland to benefit people and wildlife alike. New features

included wildflower meadows, logs for children to scramble over, a community orchard, picnic benches, and accessible pathways.

Residents were actively involved in the project, shaping the plans by attending a community open day. The contrast is striking. Use of the park has rapidly increased, with parents having to drag eager kids off the logs, and mums pushing babies through the park rather than along the road. Following the success of Euclid Park, The Mersey Forest has been commissioned to create a similar space at nearby Barley Road Play Area.

Partners and funders include:

Grappenhall and Thelwall Parish Council Play Pathfinder Programme

Related policies:

2. Communities

13. Wildlife

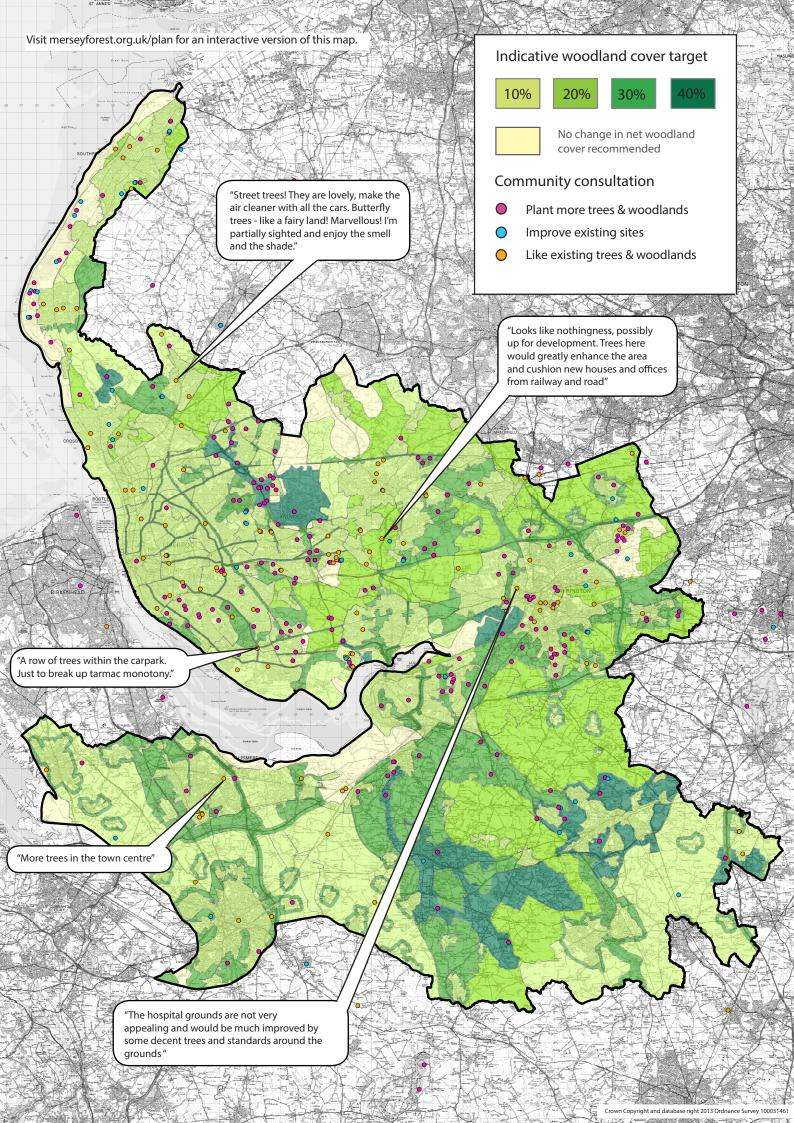
6. Recreation

17. Health

18. Education

Read the full case study:

merseyforest.org.uk/naturalplay



Where

Where and what we plant is guided by woodland cover targets and associated policies, which are set out for each Local Authority area. In all cases the local context is considered prior to any planting. We also use green infrastructure mapping (see policy 9) to inform what is most needed from the planting in a particular area. It is important to read the Where policies presented in the following sections in conjunction with policy 4 on planting and design, as well as the other overarching Who, What, How, and Why policies (policies 1-20).

The woodland cover targets are indicative only and the policies set out aspirations of what may be appropriate in each area (rather than definite plans of what must happen). The targets show the total net woodland in each area, rather than new planting targets (except where no net change in woodland cover is recommended, where the total existing woodland is not presented). In order to reach this target there may be a mixture of new planting as well as some woodland loss. The boundaries of the policy areas are not exact, but can be used to broadly guide policy and action.

The targets and policies were developed with our Local Authority partners and through wider consultation. They take into account factors such as national character areas, local landscape character, biodiversity, and existing woodland cover. A separate document (available at www.merseyforest. org.uk/plan) sets out in greater detail how they were created.

The targets and policies should not conflict with Local Authority planning policies, but should support them. They reflect, and are proposed within the context of, existing land uses and planning policies. However, if this context alters (e.g. if the Local Authority releases Green Belt land for development), it may be necessary to reassess the targets. The targets and policies can be of use in helping to determine appropriate mitigation planting within and around new developments, as well as in the nearby landscape. The National Planning Policy Framework¹⁸⁷ states that an "approved Community Forest plan may be a material consideration in preparing development plans and in deciding planning applications".

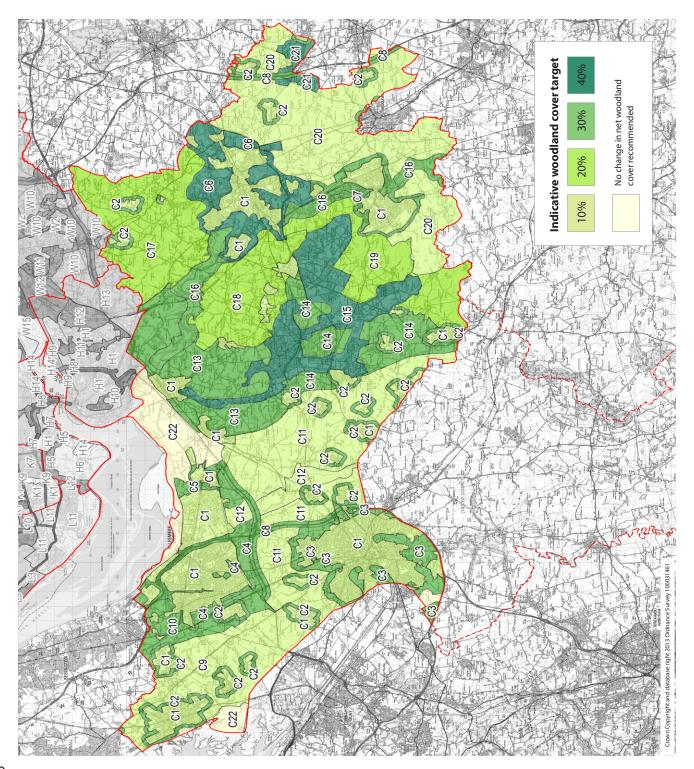
Cheshire West and Chester 70 Halton 72 Knowsley 74 Liverpool 76
Sefton 78
St.Helens 80
Warrington 82

Cheshire West and Cheshire

Cheshire West and Chester is the most rural local authority in The Mersey Forest. It is largely agricultural, with woodland around Delamere Forest in particular, which is a significant recreation and timber resource. Trees and woodlands support the regeneration of towns and cities, such as Chester, Ellesmere Port, Northwich, and Winsford. Northwich Woodlands is a vibrant community woodland, with an active Friends of Group, on reclaimed post-industrial land. There are proposals to create a similar Forest Park around Frodsham. The Mersey Estuary is an important feature of the landscape. The Mersey Forest covers the northern part of Cheshire West and Chester, as this is where most of the communities are.

Indicative woodland cover target (%) and policies

Visit merseyforest.org.uk/plan for an interactive version of this map.



- C1. Urban areas, settlements and employment sites: Plant individual trees, groups of trees and small woodlands on appropriate and available urban areas, settlements and employment sites, such as school playing fields, open spaces, streets, highway verges, in the grounds of large institutions, derelict land, and development sites. This may be particularly important in Chester. Target planting to meet identified green infrastructure needs.
- **C2. Settlement buffers**: Plant trees and woodlands around settlements to provide a buffer with the surrounding landscape, but maintaining important and valued views.
- **C3. Around Chester**: Plant trees and woodlands around Chester to provide a buffer with the surrounding landscape, but maintaining important and valued views. For example, plant trees at the Countess of Chester Country Park. Create copses and woodlands in the agricultural land to the south of Chester and around the River Dee.
- **C4. Around Ellesmere Port:** Plant trees and woodlands to create a multi-use linear or green ring around Ellesmere Port, linking the M53 and Shropshire Union Canal Corridor, Rivacre Valley and Booston Wood.
- **C5.** In and around Stanlow, Ince and Elton: Plant interim and long term small woodlands and copses within a pattern of hedgerows and hedgerow trees. Small scale planting on marshland fringes could act as a screening.
- C6. Northwich Woodlands Forest Park and around Northwich: Further develop the Forest Park, its use, connectivity, and interconnection with Northwich, to complement the regeneration of the town in its rural setting. Expand woodlands to include Wallerscote, taking into consideration existing non-woodland habitats, and buffer ancient semi-natural woodlands. Create a woodland setting for the employment sites to the east of Northwich, principally at Wincham.
- **C7. Around Winsford:** Create woodland as an attractive setting for new development, employment sites, and transport corridors; screening the visually intrusive urban area from the surrounding landscapes.
- **C8. Motorways:** Plant linear trees and woodlands and copses around motorways, to help to screen them.
- **C9. Rolling farmland from Neston to Saughull:** Create small woodlands. Help to screen busy highways and commercial developments, and buffer riparian zones. Maintain hedges and plant hedgerow trees and orchards, and create ponds. The farmland nearer to the Dee Estuary is used for foraging by birds.
- C10. Rolling farmland around Hooton, Childer Thornton, and Capenhurst: Create small woodlands and copses within a pattern of hedgerows and hedgerow trees, screening man-made structures and buffering ancient semi-natural woodland.
- **C11. Agricultural land around Chester and the West Lowland Plain:** Create small copses and woodlands to screen major highways and views towards Stanlow. Maintain hedges and plant hedgerow trees and orchards.
- **C12. River Gowy:** Sensitively locate planting in and around Gowy landfill and derelict land. Maintain open habitat in the Gowy Meadows.
- C13. Frodsham Ancient Woodlands Forest Park: Establish a woodland framework around Frodsham and Helsby, linking to the Sandstone Ridge and long distance trail, and into the Weaver Valley. It is inappropriate to plant on the sandstone escarpment ridge line. Create a woodland buffer on suitable land between the settlements and the motorway. Around Aston, create large woods, maintain hedges and plant hedgerow trees and orchards. Buffer and connect ancient semi-natural woodlands.

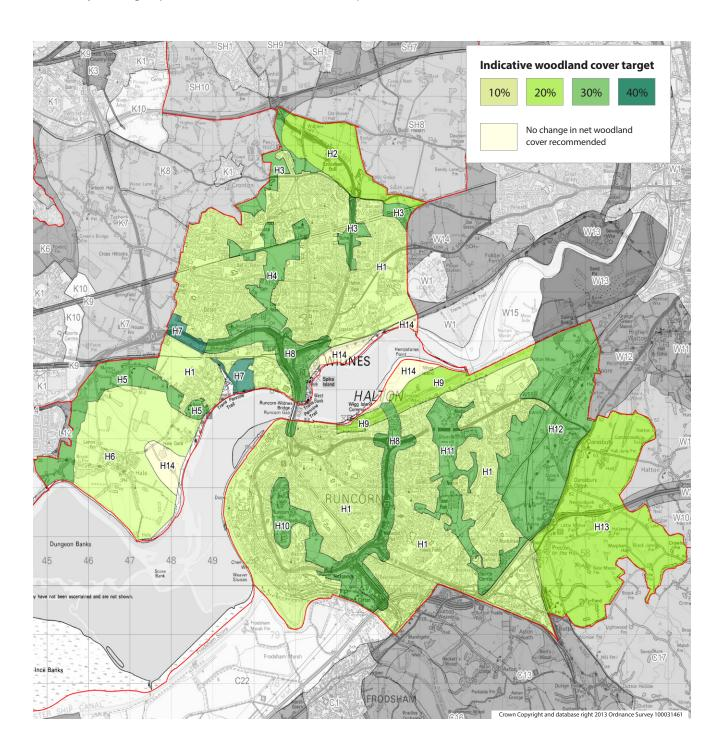
- **C14. Around Delamere Forest:** Create a well-wooded landscape around Delamere Forest and towards the Cheshire Plain. Extend and plant woodlands in agricultural areas, on steeper slopes of the Sandstone Ridge and Fringe, and along the long distance trail. It is inappropriate to plant on the sandstone escarpment ridge line. Take into account other habitats in the area such as meres and mosses. Maintain and restore hedgerows and hedgerow trees and orchards. Create heathland and meadows.
- C15. Delamere Forest, Sandy Woods, and Sandstone Ridge: Expand the well-wooded landscape around Delamere Forest, along the Sandstone Ridge and long distance trail, and on steeper slopes. It is inappropriate to plant on the sandstone escarpment ridge line. Extend and plant medium to large woodlands from Oakmere to Little Budworth. Take into account internationally significant meres and mosses in the area, along with other non-woodland habitats. Maintain and restore hedgerows, hedgerow trees, and orchards, and create heathland and meadows, including following quarry restoration. Retain water bodies.
- **C16. Weaver Valley:** Extend the wooded nature by planting on the valley shoulders, sides and, where appropriate, floor, buffering and connecting ancient semi-natural woodland. Ensure planting does not block the line of the valley floor. Manage existing woodlands with special regard to ancient semi-natural woodlands.
- C17. Rolling farmland around Antrobus, Comberbach, Arley, and Whitley: Create woods within the open agricultural landscape, buffering ancient semi-natural clough woodlands. Maintain hedges and plant hedgerow trees and orchards.
- C18. Rolling farmland from Kingsley to Hartford: Plant trees and small woodlands, especially on the transitional slopes of the Sandstone Ridge, including hedgerows, hedgerow trees, and orchards, and to restore areas of sand quarrying.
- **C19. Rolling farmland from Tarporley to Winsford:** Create small copses and restore and plant hedgerows and hedgerow trees. Do not restrict long distance views to Lowland Plain, Weaver Valley, Peak District and the Peckforton Hills.
- **C20. Eastern Lowland Plain and nearby areas:** Create occasional woodlands, buffering ancient semi-natural woodland within and just over the boundary. Maintain and plant hedgerow trees. Help to screen views of large-scale industry, but do not obstruct long distance views of the Sandstone Ridge and Peak District.
- **C21. Around Rudheath Woods:** Mange the remnant heathland. Develop and potentially extend the sandy woods as a recreational resource.
- C22. Drained marshes, mudflats and saltmarshes of Frodsham Marsh, the Lache Eyes, Ince Banks, and Dee Estuary: Woodland planting is inappropriate. Safeguard the open nature of these designated areas and manage hedgerows.

Halton

Halton consists of the urban areas of Widnes and Runcorn and surrounding countryside. Runcorn in particular has well-wooded areas. Street tree planting within the urban areas supports regeneration, health and wellbeing, and resilience to climate change. The Mersey Estuary passes through Halton, the western end of the Upper Mersey Forest Park lies within Halton and there are extensive areas of woodland planting on reclaimed land. Tree planting schemes by the side of motorways has been successful in Halton, and there will be particular opportunities for tree planting in connection to the Mersey Gateway Bridge.

Indicative woodland cover target (%) and policies

Visit merseyforest.org.uk/plan for an interactive version of this map.



H1. Urban areas, settlements and employment sites:

Plant individual trees, groups of trees and small woodlands on appropriate and available urban areas, settlements and employment sites, such as school playing fields, open spaces, streets, highway verges, in the grounds of large institutions, derelict land, and development sites. Target planting to meet identified green infrastructure needs. Tree planting could help to buffer the ancient semi-natural woodlands, such as at Flood Brook Clough and Murdishaw Woods.

- **H2. North Widnes farmland bordering St.Helens:** Expand existing woodlands. Plant around fields, including hedges and hedgerow trees, and wooded field ponds. Plant linear woodland belts, copses, and trees to soften urban fringes and the built form, with advanced planting within any new developments. Denser planting along roads such as the A557. Develop access links from Widnes to Bold Forest Park in St.Helens, such as along the St.Helens 'Mineral' line railway, recognising this as a Local Wildlife Site.
- H3. North Widnes: Expand existing woodlands. Plant around fields, including hedges and hedgerow trees, and wooded field ponds. Plant linear woodland belts, copses, and trees to soften urban fringes, roads and the built form, with advanced planting within any new developments. Create links to the Local Wildlife site at Pex Hill that, although in Knowsley, is used by Halton residents.
- **H4. Ball O'Ditton Parkland:** Conserve and enhance the tree lined avenue along Dundalk Road. Enhance the scrub vegetation and woodland belts which screen the urban areas, creating new woodlands to soften the edges and around new developments. Conserve and enhance existing green infrastructure.
- H5. Farmland from Speke round to Hale Bank: Create a strong filter to the urban edges to the east of Speke, the south of the A561 and 562, and Hale Bank, by planting hedgerows and small woodland blocks, conserving the pattern of larger blocks of prominent geometric woodland on higher ground, and buffering the ancient semi-natural woodland at Mill Wood, on the boundary with Liverpool. Conserve the mosaic of woodland and wildflower meadows at Pickering's Pasture.
- H6. Agricultural area around Hale: Conserve the large blocks of prominent geometric woodland on higher ground, buffering ancient semi-natural woodland at Old Plantation. Restore hedges, hedgerow trees and ponds. Conserve the open and exposed character, including saltmarshes and mudflats along the Mersey Estuary, and the open, expansive views and long distance footpaths, including the Trans Pennine Trail and the Mersey Way.
- **H7.** Reclaimed derelict sites and development areas along the River Mersey: Create a woodland structure to the edge of the Mersey, whilst maintaining open views of the estuary for people and wildlife.
- **H8. Mersey Gateway:** Create woodland habitats along the project area, from the central expressway to Speke Road. This will help buffer nearby housing from the route, reducing both noise and air pollution. New tree and woodland planting could buffer

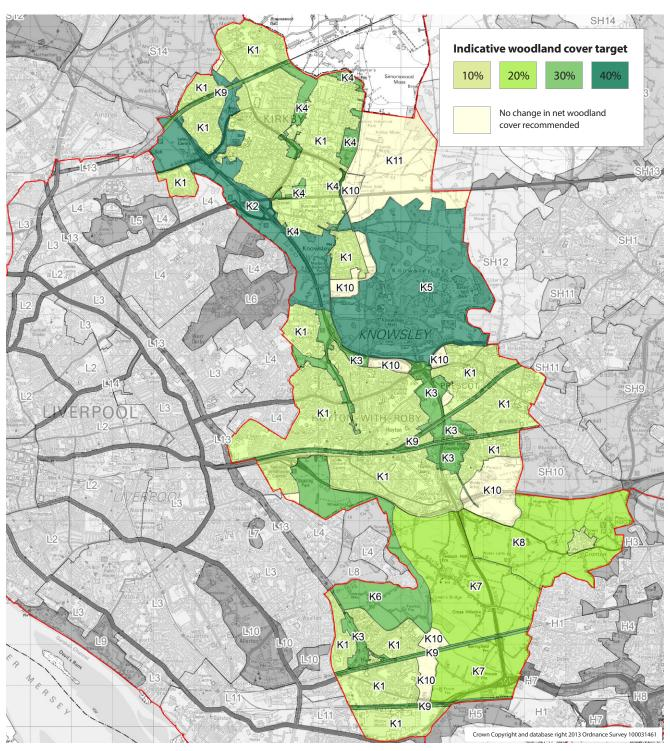
the ancient semi-natural woodland at Flood Brook Clough, just outside of this area.

- H9. Upper Mersey Forest Park: In this area of the Forest Park, large woodland planting is inappropriate next to the saltmarsh (which is of importance for nesting birds) but some native scrub and hedge planting is acceptable and a combination of reedbed and willow carr could boost willow tit numbers and encourage migrant fall. Open views of the estuary should be maintained for people and wildlife. Small copses and linear belts of woodland can help to screen industry and provide a sense of separation.
- H10. Clifton to Runcorn Hill: Create a well wooded landscape in this open corridor, with new planting of woodland belts to soften urban edges. Restore lowland heath on the sandstone outcrops and manage scattered trees to ensure they do not enclose and restrict views from the top of Runcorn Hill. Create links to the Weaver Valley and Frodsham Forest Park in Cheshire West and Chester.
- H11. Norton Wooded Parkland: Improve and enhance the existing pattern of woodlands with pockets of open grassland in the Town Park corridor. Conserve and enhance the enclosed character of woodland on high ground and within Murdishaw Valley, and the wooded character of the Bridgewater Canal. Plant new woodland along urban fringes. Plant avenues and trees along tracks and entrances to parks, and near to Norton Priory to soften the appearance of industry. Take into consideration the many heritage elements of these woods, as a remnant of the Norton Estate and the Bridgewater Canal.
- H12. Moore Village and Keckwick Brook Valley: Create a well wooded setting for the new developments in the east of Runcorn. Plant woodlands (including wet woodlands) and hedgerows, along with wetlands and wildflower meadows to link features. Restore and plant hedgerows and hedgerow trees. Link existing woodland on high ground, to reinforce the continuous wooded character. Enhance the mixture of open grassland and woodland along the Bridgewater Canal and Keckwick Brook. Some creation of wet woodland (alder / willow carr) along the Keckwick Brook would be valuable to provide more habitat for Willow Tits and Lesser Spotted Woodpeckers, both now nationally rare breeding birds.
- H13. Agricultural land from Dutton to Daresbury: Enhance and plant hedgerow trees, scattered woodlands in irregular blocks, and linear wet woodlands along rivers and streams (such as the ancient semi-natural woodland of Barkers Hollow on Keckwick Brook). Plant small copses around Daresbury, Daresbury Park fringes and along the M56 to enhance urban development and reduce their prominence. In the north, new woodland planting on higher ground can enhance the wooded horizon. Where woodlands are single species, plant a narrow belt of mixed species to integrate into the landscape. Designate suitable woodlands as Local Wildlife Sites.
- **H14.** Marshland on the banks of the Mersey to the east of Runcorn and adjacent to Ram's Brook: Manage these important open habitats appropriately for nesting birds, and to maintain open views of the estuary for people and wildlife.

Knowsley

Knowsley has significant urban populations in Kirkby, Huyton, Prescot and Halewood. It also has the highest woodland cover of the local authorities within The Mersey Forest; at over 12% cover it is higher than the England average. Making the most of this resource and strengthening the connections between green assets is important, for both people and wildlife. Increasing access will help to provide recreation and tourism, sustainable travel routes, education and improved health and wellbeing. The reclamation of Cronton Colliery provides a strategic opportunity to link to the Bold Forest Park chain in St.Helens. Street tree planting continues to make urban areas more attractive and resilient to climate change.

Indicative woodland cover target (%) and policies



- K1. Urban areas, settlements and employment sites: Enhance the standard and support the management of publicly accessible woodland, especially targeting those woodlands with the lowest quality standard scores in the Green Space Strategy. Plant and manage individual trees, groups of trees and small woodlands on appropriate and available urban areas, settlements and employment sites, such as school playing fields, open spaces, streets, highway verges, in the grounds of large institutions, derelict land, and development sites, and as part of the principal regeneration areas, to provide a new landscape structure and woodland setting for the built environment. Target planting to meet identified green infrastructure needs.
- **K2.** Strategic green links (Alt Corridor, Valley Corridor, M57 Green Belt Corridor): Enhance the standard and support the management of publicly accessible woodland, especially targeting those woodlands with the lowest quality standard scores in the Green Space Strategy. Create and manage woodland in these northern strategic green links as defined in the Local Plan. Strengthen the areas around and between the existing woodland blocks north of Stocksbridge Village and to the west and north of Knowsley Village (e.g. Little Wood, Howards Pits, Knowsley Wood, etc), softening urban fringes, industry and roads. The brooks support water voles, so planting around them should be limited. Planting should complement grassland and wetland habitats, and important grassland corridors along the M57 corridor should be retained.
- K3. Strategic green links (Whiston to Cronton Corridor, Halewood Triangle, Stadt Moers Park): Enhance the standard and support the management of publicly accessible woodland, especially targeting those woodlands with the lowest quality standard scores in the Green Space Strategy. Manage key woodland sites such as Stadt Moers Park and Halewood Triangle to realise the benefits of good quality green space; further planting in these areas is not advisable due to the importance of grasslands. Plant new woodland elsewhere within the strategic green links as defined in the Local Plan, including the Whiston to Cronton Corridor. These strategic links have significance to neighbouring local authorities, such as Halewood Triangle links with the Transpennine Trail, Liverpool Loop Line at Gateacre, and the National Cycle Network; and links to Cronton extending into the Bold Forest Park chain in St.Helens.
- **K4. Knowsley Industrial and Business Parks:** Plant new woodlands and manage existing woodlands on the periphery of the industrial and business parks, in line with Knowsley Industrial Park Regeneration Framework, using these green assets to enhance the economic setting.
- **K5. Knowsley Estate:** Assist with the management of woodland assets of private landowners, including Knowsley Park. Explore opportunities for biomass with private landowners.
- K6. Periphery of Netherley and to the north of Halewood:

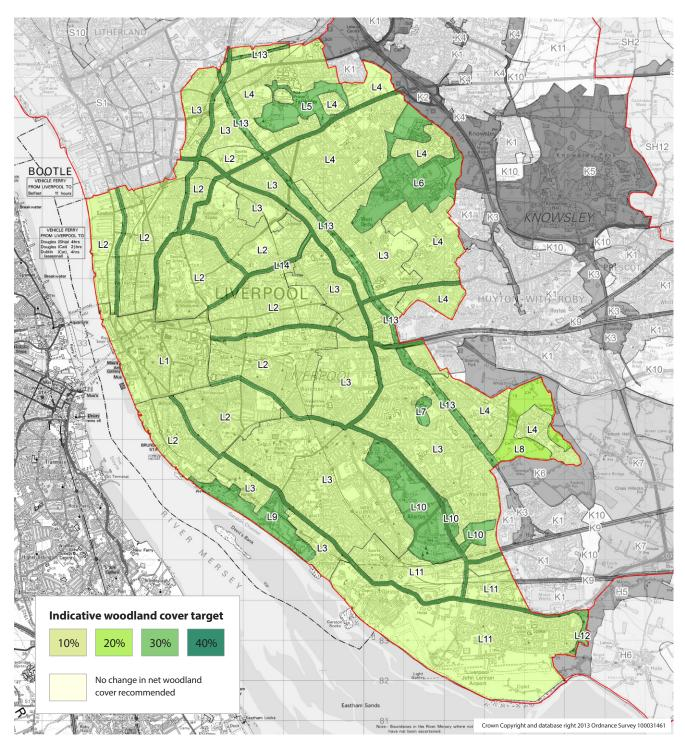
Create a well-wooded urban fringe and as a setting for new development, with woodland planting complementing and not impacting on important grassland and wetland habitats. Brooks support water voles, so planting along these should be limited.

- K7. Tarbock agricultural lands: Plant small-medium scale woodlands and restore the hedgerow structure, using hedgerows to link woodlands. Diversification of the landscape will support hare populations, but ensure that woodland planting does not impact on large areas of species rich grassland and act as a barrier to population movements. Planting should complement grassland and wetland habitats. It is generally not appropriate to plant around ponds and to connect them to other habitats as it could result in changes to their unique and historic ecology.
- **K8. Cronton and Pex Hill agricultural lands:** Plant small to medium scale woodland and restore hedgerow structure in agricultural areas, including associated with dwellings, along tracks and the urban fringes, using hedgerows to link woodlands. Diversification of the landscape will support hare populations, but ensure that woodland planting does not impact on large areas of species rich grassland and act as a barrier to population movements.
- **K9. Rail corridors:** Target the rail corridors cutting across Knowsley for tree planting and management. Opportunities and constraints may arise from electrification.
- **K10. Urban extensions:** The Local Plan has reserved or safeguarded these broad locations for potential urban extensions. Safeguard existing woodland where possible, use tree and woodland planting to create a setting for these new developments, and increase access to woodland and green infrastructure resources. Pay special regard to remnants of the historic Halsnead Estate. Utilise opportunities for woodland planting as part of any new development at Cronton Colliery, to extend the Bold Forest Park chain from St.Helens as an important recreation resource for Knowsley and St.Helens, as well as Warrington, Halton, and Liverpool, making links to Stadt Moers Park.
- **K11. Simonswood Moss:** Large scale tree planting is generally inappropriate. Isolated trees and tree clusters may be appropriate along tracks, roads and around farmsteads, as well as hedgerows and hedgerow trees. Maintain the predominantly open land as important pink-footed geese feeding areas.

Liverpool

Liverpool is the most urban local authority within The Mersey Forest and whilst this means that there is less opportunity for the creation of large new woodlands, there is much potential to improve the management of existing woodlands, deliver smaller scale community planting schemes, and extend street tree planting both along the main routes into the city and within local neighbourhoods. This will bring The Mersey Forest to people's doorsteps and thereby help to improve health and wellbeing, tackle issues of health and green space inequality, improve educational attainment, create a city that is more resilient to climate change, and support tourism and the local economy. This will create an attractive setting for people to live, work and invest.

Indicative woodland cover target (%) and policies



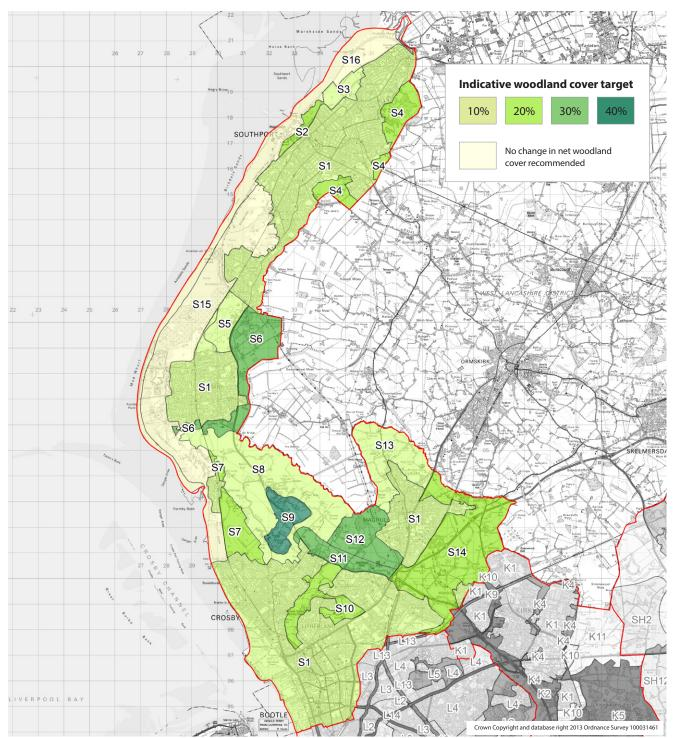
- L1. City centre: Plant trees within new developments and in the public realm (including within open spaces, school grounds, streets, etc), to enhance quality of place, adapt to climate change, and support wildlife, without negatively impacting upon the historic environment or other valued habitats. Target planting to meet identified green infrastructure needs.
- L2. Inner area Strategic Investment Areas: Continue street tree and urban planting to provide a range of green infrastructure functions and contribute to the Strategic Investment Areas of 'Atlantic Gateway', 'Eastern Approaches', and the 'GreenPrint for Growth' in North Liverpool/South Sefton. Plant trees within new developments and in the public realm (including open spaces, school grounds, streets, etc), to enhance quality of place, adapt to climate change, and support wildlife, without negatively impacting upon other valued habitats. Temporary planting on low value grasslands awaiting regeneration, including short rotation coppice for biomass production, could also be beneficial in bringing trees to into areas with low tree cover and tying in with regeneration plans by incorporating green infrastructure at an early stage.
- **L3. Outer area:** Continue street tree and urban planting (within the public realm, open spaces, school grounds, streets, etc) to meet green infrastructure needs.
- L4. Outer area regeneration fringes and Strategic Investment Areas: Undertake street tree and urban planting (within the public realm, open spaces, school grounds, streets, etc) to meet identified green infrastructure needs.
- L5. Fazakerley: Manage existing woodlands, grassland and wetland habitats within the adopted Sites of Nature Conservation Value at Fazakerley Brook, Playing Fields, and Sewage Works, as a key gateway into the city and in support of the Approach 580 Strategic Investment Area. The River Alt and Fazakerley/Tue Brook supports water voles, so planting will need to take this into account.
- L6. Croxteth Local Nature Reserve: Manage existing woodlands and associated habitats, including at Mull Wood. Explore opportunities to expand woodland cover without negatively impacting upon locally important grassland habitats.
- **L7. Childwall Woods and Fields Local Nature Reserve:** Manage existing woodland and grassland habitats to conserve the valuable botanical diversity at this important local site.
- L8. Open land at Netherley: Work with Knowsley Council to create a well-wooded landscape on the urban edge. For example, through tree planting on the two golf courses and other open land at Netherley, taking care to complement grassland and wetland habitats.
- **L9. Otterspool Green Wedge:** Manage existing woodland and grasslands at Otterspool and the former Garden Festival Site. Where appropriate and without negatively impacting upon other valuable habitats, explore opportunities to increase tree cover on parkland and other open space in the Green Wedge.

- **L10. Calderstones/Woolton Green Wedge:** Manage existing woodland and grassland habitats at Allerton (Eric Hardy). Where appropriate and without negatively impacting upon other valuable habitats, explore opportunities to increase tree cover on parkland and other open space in the Green Wedge.
- L11. Speke and Garston: Manage existing woodland and plant new trees where appropriate to provide an attractive setting for new development. Plant trees on road verges in Speke and along approaches to Liverpool John Lennon Airport which is a key gateway into The Mersey Forest. Other planting can take place within the public realm, open spaces, school grounds, streets, etc. Manage grassland habitats and public access at the Speke and Garston Coastal Reserve in a manner sensitive to its importance for estuarine wildlife.
- **L12. Mill Wood and Alder Wood Local Nature Reserve:** Work with Halton and Knowsley Councils to manage the ancient semi-natural woodland, and, where appropriate and without negatively impacting upon other valuable habitats, explore opportunities to expand cross boundary woodland cover.
- **L13. Liverpool Loop Line:** Manage woodlands and wooded parklands at sites along and adjacent to the Loop Line. Any new tree planting should complement grassland and wetland habitats.
- **L14. Major radial routes into the city:** Where appropriate, plant trees along major radial routes into the city and Queens Drive to improve air quality, enhance quality of place, adapt to climate change and support wildlife.

Sefton

Sefton has a significant and well-wooded coastline, with pine forests supporting a red squirrel population. The management of these coastal woodlands, which has multiple land ownership, requires on-going dialogue between the landowners and the different interests. The area is significant for wildlife, tourism, timber production, local recreation, and as a buffer to local settlements. There is a significant urban population at Bootle, Litherland and Maghull, where it borders on Liverpool, and at Southport and Formby to the north. Urban tree planting can help to reduce health inequalities, combat climate change, and help with regenerating these communities. Sefton Meadows Forest Park could also serve this population.

Indicative woodland cover target (%) and policies



S1. Urban areas, settlements and employment sites:

Plant individual trees, groups of trees and small woodlands on appropriate and available urban areas, settlements and employment sites, such as school playing fields, open spaces, streets, highway verges, in the grounds of large institutions, derelict land, and development sites. Target planting to meet identified green infrastructure needs. Incorporate habitats and tree planting in new development as part of the statutory planning process. Planting should contribute to the GreenPrint for Growth in North Liverpool/South Sefton.

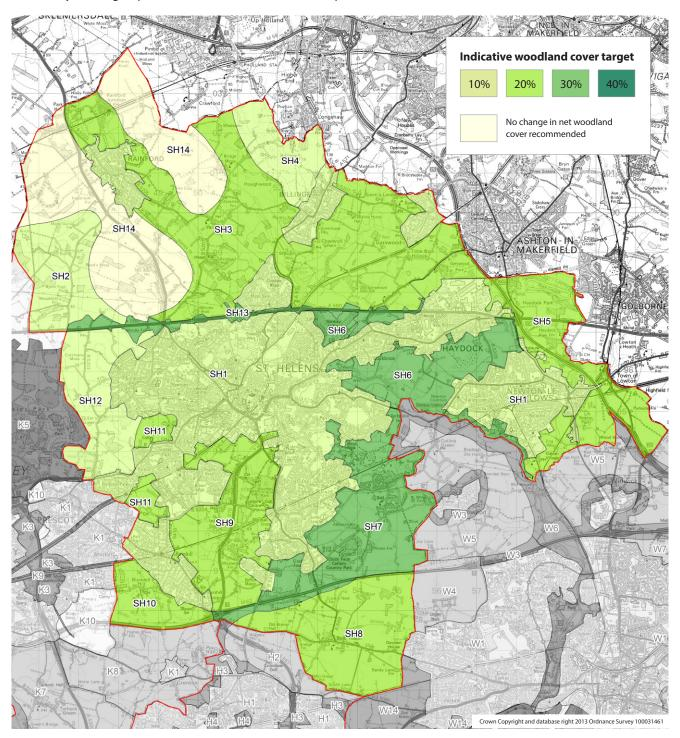
- **52. Victoria and Princes Parks:** Plant new trees and woodlands to meet green infrastructure needs. Use appropriate planting for the Red Squirrel Stronghold.
- **S3. Southport and Hesketh Golf Courses:** Manage woodlands associated with the golf courses in accordance with The Sefton Coast Woodlands Forest Plan.
- **S4.** Carr Farmlands to the east of Southport, including Meols Hall, Town Lane and Foul Lane: Retain existing woodland blocks and copses as an important recreation resource. Plant additional and sporadic small geometric woodlands as a buffer on the urban edge and hedgerow trees. Planting should complement grassland and wetland habitats and should be appropriate to the Red Squirrel Stronghold. Biomass cropping may be appropriate.
- **S5. Woodvale:** The aerodrome precludes significant tree planting. The agricultural landscape of the dune backlands to the north of the airfield is appropriate for heathland, wetland, and grassland habitats. Hedgerows should be maintained and planted as a buffer to the A565.
- **S6. Dune backlands near Formby:** Concentrate planting to small woodland blocks in the agricultural areas around Formby Hall. Maintain and plant hedgerows as a buffer to the A565 between Formby and Ainsdale. Use appropriate species and planting for the Red Squirrel Stronghold. Wetland ditches support water voles, and new linear planting along ditch boundaries, and associated with slacks and field ponds, should be limited. Maintain the predominantly open land to the south of Formby, and around Downholland Moss Lane and North Moss Farm.
- **S7. Dune backlands near Hightown:** Concentrate small woodland blocks and tree planting around Hightown's eastern boundary, maintaining predominantly open land elsewhere. Ensure that planting complements wetland and grassland habitats, including pink-footed geese feeding areas, and protect the open dune system. Use appropriate species and planting for the Red Squirrel Stronghold.
- **58. Carr and Estate Farmlands to the east of Hightown, around Crosby and Ince Blundell:** Carefully balance new planting with wetland and grassland habitats, and the predominantly open land which is important for pink-footed geese. Concentrate planting of sporadic small woodland blocks around Ince Blundell village. Elsewhere, plant adjacent to

- existing woodlands, hedgerows and tree lines, and to buffer urban areas. Wet woodland planting can be targeted to the area, including adjacent to the Alt. Planting should be appropriate to the Red Squirrel Stronghold. Biomass cropping may be appropriate.
- **59. Area around Crosby and Ince Blundell Halls:** Retain and manage the historically important woodland which is a Local Wildlife site. New planting is limited, but should be in keeping with the historic environment and the Red Squirrel Stronghold, and recognise the importance of grassland habitats.
- **S10. Rimrose Valley Country Park:** Further develop as a recreational resource with important woodland, wetland, and grassland habitats. Any planting should be appropriate to the Red Squirrel Stronghold.
- **S11. Thornton to Switch Island Link Road:** Plant trees and woodlands as mitigation, using appropriate planting for the Red Squirrel Stronghold and so as not to conflict with grassland habitats.
- **S12. Sefton Meadows Forest Park:** Further develop as a recreational resource, ensuring that woodland planting complements grassland and wetland habitats, and especially does not take place on grassland Local Wildlife Sites. Planting should be appropriate for the Red Squirrel Stronghold. Small woodland blocks and hedgerows are appropriate.
- **S13. Settled farmland areas around Lydiate:** Manage existing hedges and replant hedges and hedgerow trees. Concentrate planting of small sporadic woodland blocks around Maghull and to buffer the ancient semi-natural woodland at Lydiate Wood. Ensure planting complements important grassland and wetland habitats, and are of appropriate species for the Red Squirrel Stronghold. Maintain the predominantly open land as important pink-footed geese feeding areas.
- **S14. Settled farmland areas around Maghull and Melling,** and extending to Kirkby and Aintree: Manage existing hedges and woodlands. Replant hedges and hedgerow trees, trees assoicated with field ponds, and plant small sporadic woodland blocks, ensuring they complement important grassland and wetland habitats. Concentrate planting around Maghull and the major transport routes.
- **S15. Sefton Coast Woodlands:** Manage the coastal woodlands, which are concentrated around Formby, in accordance with The Sefton Coast Woodlands Forest Plan; recognising the importance of the internationally significant open dune system, as well as the pine woodlands as a Red Squirrel Stronghold, and important recreational area.
- **S16.** Sandy foreshore and the coastal marshlands at Crossens Marsh: It is inappropriate to plant.

St.Helens

St.Helens has a mixture of rural and urban areas. The maturing woodland in St.Helens has significant potential to support the regeneration of the town. Woodland on former colliery spoil heaps in the south of St.Helens, now collectively being termed as Bold Forest Park, could provide a recreation resource for much of Merseyside, with potential to serve neighbouring authorities. In addition, Sankey Valley, with links through Warrington and into Widnes, is a green infrastructure resource for local communities which can provide multiple functions. Rural diversification is a key issue being addressed by the Local Authority, the local business community and other partners.

Indicative woodland cover target (%) and policies



SH1. Urban areas, settlements and employment sites:

Plant individual trees, groups of trees and small woodlands in appropriate urban areas, settlements and employment sites, such as school playing fields, open spaces, streets, highway verges and institutional grounds. Planting associated with development sites and derelict land should be either temporary or structural in nature, so as not to compromise redevelopment potential. Target planting to meet identified green infrastructure needs. Continue developing the greenway network.

SH2. Agricultural Mossborough: Enhance hedgerows and woodland blocks. Create shelterbelts along roads and field boundaries, but maintain the open landscape as a pink-footed geese feeding area. Diversifying the landscape will support hare populations, but planting should not impact on large grassland areas, or form a barrier to population movements.

SH3. North St.Helens landscapes of Arch Lane Slopes, Weathercock Slopes, Rainford Slopes, Carr Mill Dam and Old Garswood Park: Large woodland planting is inappropriate. Restore hedges and hedgerow trees, and plant copses, small woodlands, and shelterbelts within the existing field pattern, enhancing ancient semi-natural and parkland woodlands. Expand riparian planting along watercourses. Increase woodland density and size where appropriate and use to soften urban edges such as at Garswood. Diversifying the landscape will support hare populations, but planting should not impact on large grassland areas, or form a barrier to population movements.

SH4. Billinge Hill: Large woodland planting is inappropriate. Do not plant on the summit to maintain visibility and views. Expand existing woodlands and riparian woodland cloughs, and restore hedgerows and small woodlands near buildings on the lower slopes.

SH5. M6 Corridor and East St.Helens: Create an attractive gateway to St.Helens, with woodland planting by the M6 (especially western sections) and interchanges. Expand existing woodland (including at Haydock Park through planting blocks, copses, belts and hedgerows), and provide a setting for Haydock Industrial Estate, the identified location of a Strategic Rail Freight Interchange at the former Parkside Colliery, the urban edge (including Haydock and Newton-le-Willows), and other developments. Planting should complement grassland and wetlands.

SH6. Sankey Valley: Connect habitats including woodlands, glades, water bodies, hedgerows and valley slopes. Plant woodlands by existing valley clough woodlands (including ancient semi-natural woodland at Court Wood and at Red Brow Wood, just outside of this area by the Sankey Valley Industrial Estate), to screen developments, extend into residential and employment sites, and along recreational links between Bold Forest Park, Stanley Bank, and Sankey Valley, and into Warrington. Create significant woodland through the restoration of Wood and Lyme Pits.

SH7. Bold Forest Park north: Create a unified woodland structure and interconnect former colliery sites (including extending to Cronton Colliery in Knowsley) by restoring,

expanding, and planting woodland blocks, copses, shelterbelts and hedgerows to provide a significant and diverse recreational resource for St.Helens, Knowsley, Halton, and Warrington, buffer urban edges, and improve the M62 corridor. Diversifying the landscape will support hare populations, but planting should not impact on large grassland areas and wetlands, or form a barrier to population movements. Planting is inappropriate at Colliers Moss Common (including Bold, Burtonwood, Colliers, Parr and Sutton Mosses).

SH8. Bold Forest Park south: Plant woodlands, shelterbelts and hedgerows in balance with the open landscape to tie this area in with the rest of Bold Forest Park to the north. Reinstate fragmented woodland and hedgerows along roads and field boundaries, linking woodlands with hedgerows. Create smaller wet woodlands by water pits and field ponds. Diversifying the landscape will support hare populations, but planting should not impact on large grassland areas and wetlands, or form a barrier to population movements.

SH9. A570 Link Road: Enhance existing woodlands and link with reinstated hedgerows. Plant alongside roads and urban edges, such as to the east of Rainhill, and to improve the setting of Lea Green Economic Employment Zone. Diversifying the landscape will support hare populations, but planting should not impact on large areas of grasslands and wetlands, or form a barrier to population movements. Create links to Bold Forest Park.

SH10. Blundell's Hill and south-west of Rainhill: Large woodland planting is inappropriate. Enhance shelterbelts and hedgerows, including on the upper slopes of Blundell's Hill. Avoid planting along the M62 as it would reinforce the strength of this corridor. Plant woodland to soften the urban edge along the Rainhill ridge, but maintain the historic Rainhill skyline and views to the south. Plant wet woodland pockets to enhance distinctive water pits. Ensure planting complements grasslands.

SH11. Big Dam and Rainhill Golf Course: Create cohesive open spaces by further planting on the golf courses and playing fields. Plant woodland in the south and west to soften urban edges. Planting should complement grassland and wetlands.

SH12. Agricultural land west of Eccleston: Restore hedges and hedgerow trees. There are limited opportunities for planting, but small woodlands, tree belts and copses by farms should complement grassland and wetlands.

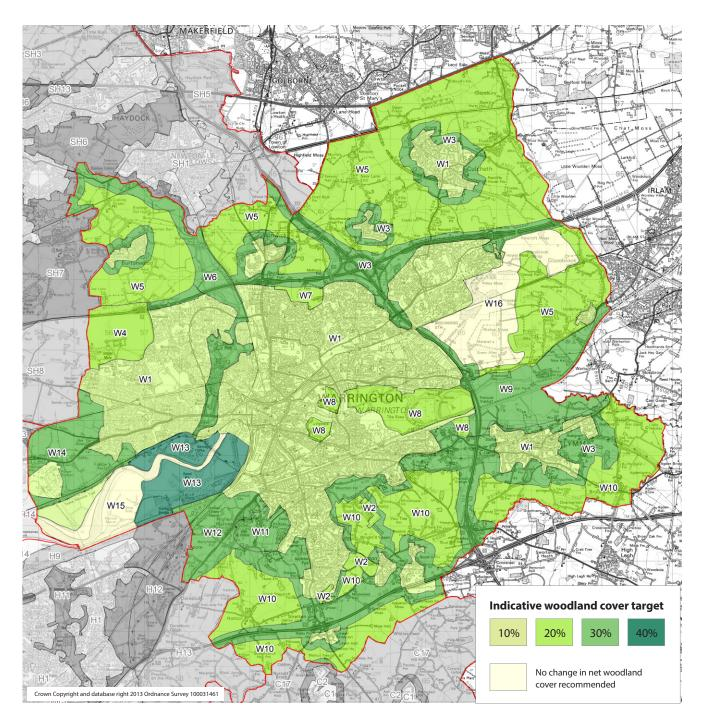
SH13. A580 Corridor: Plant woodland and shelterbelts to screen built development from the A580, especially in Moss Bank, Haydock and Windlehurst. Target planting at road junctions. Undertake limited planting to reinforce the estate and parkland woodlands, especially around the Old Garswood Estate. Planting should complement grassland and wetlands.

SH14. Agricultural mosses around Rainford: Woodland planting is generally inappropriate. Limit tree planting to the sensitive reinstatement of historic hedgerows within the open landscape, which should be maintained as a pink-footed geese feeding area. Plant small wet woodlands by water pits and buildings around Holiday Moss.

Warrington

Warrington is a mixture of urban and semi-rural areas, crossed by major transport routes. Structure planting created by the New Town Corporation provides strong green infrastructure links. A number of strategically important green corridors cut through Warrington, such as the Manchester Ship Canal, the River Mersey, the Bridgewater Canal, and the Transpennine Trail. The Sankey Valley provides connectivity to St.Helens, and there are also connections from Burtonwood to Bold Forest Park. The proposed Forest Park in the lower Mersey Valley could be a significant recreational resource. There are opportunities for tree planting on reclaimed land and more street trees is important for the urban population, creating an attractive and resilient setting in which people can live, work and invest.

Indicative woodland cover target (%) and policies



W1. Urban areas, settlements and employment sites:

Plant individual trees, groups of trees and small woodlands in appropriate urban areas, settlements and employment sites, such as school playing fields, open spaces, streets, highway verges, institutional grounds, derelict land, and development sites, for their many benefits, including greener walking routes linking to the strategic green links and greenway network, and providing urban cooling in relation to climate change. Target planting to meet identified green infrastructure needs. Ensure the right species are used for each location. Buffer ancient semi-natural woodlands at The Dingle and Twig Wood, which are adjacent to this area, by tree planting.

- **W2. New developments:** Significant areas of native woodland should be created as part of new developments set out in the Local Plan Core Strategy, especially in the identified Strategic locations.
- **W3. Urban edges, motorways and highways:** Increase woodland planting density and create linear woodlands, including along strategic green links such as the Bridgewater Canal and the Transpennine Trail.
- W4. Omega development and around: Increase planting density, so that woodland provides part of a wider green infrastructure and habitat setting for new development, screening the motorway, and providing strategic green links to Bold Forest Park in St.Helens. Restore and plant hedges and hedgerow trees. Ensure development retains and integrates landscape features such as trees, woodland, ponds and rare flora.
- W5. Agricultural land around the M62, Burtonwood, Winwick, Croft and Culcheth: Create small woodlands and copses within a restored pattern of hedgerows and hedgerow trees. Create linear woodlands along highways, roads, and rights of way, around farm boundaries, and along the River Glaze, Sankey Brook, and Phipps Brook. Provide multi-use recreational corridors, for example connecting Burtonwood to Bold Forest Park in St.Helens and links to Rixton Clay Pits. Planting should soften any new development. Replant orchards around Croft. This area is of importance for farmland birds.
- **W6. Sankey Valley Park and St. Helens Canal:** This is an important part of the strategic green links and greenway network and should continue to be developed as a major recreational route and woodland linking with St. Helens and Halton, whilst taking account of its importance for flood alleviation. Plant trees around the stream at Sankey Brook. Planting is inappropriate at Burtonwood Moss.
- **W7. Radley Common and adjacent land:** Develop community woodland and improve woodland connectivity enhance the environmental quality as a potential setting for housing.
- **W8. Flood defence schemes on the River Mersey:** Work with the Environment Agency on appropriate mitigation for schemes, encouraging tree planting and soft engineering approaches. Safeguard open meadows (e.g. at Paddington).
- **W9.** Area north of Lymm, to the south of the A57, and to the east of the M6: Restore hedges and hedgerow trees. Plant small

copses and linear woodlands along highways and rights of way. Maintain the open 'valley bottom'. Further develop the Mersey Way to link to Rixton, create a footpath/cycleway along the Ship Canal to Rixton, and develop strategic green links such as the River Bollin and Mersey Valley.

- W10. Agricultural landscape from Hatton to Lymm: Plant copses and small woodlands in the existing hedgerow and pond pattern, and restore hedges, hedgerow trees and ponds. Connect woodlands along Bradley, Mag, Kay Lane and Massey Brooks. Expand woodland at Pillmoss, linking to Queestybirch Wood, Hatton. Increase planting density and create linear woodlands along highways, rights of way, and greenways, including strategic green links identified in policy CS5 of the Local Plan Core Strategy, such as the Bridgewater Canal, Transpennine Trail and River Bollin. This area is of importance for farmland birds.
- W11. Around Walton Hall: Support Walton Hall estate as a major attraction in a mature wooded parkland setting. Manage woodlands and plant new woodland on surrounding farmland to the south and east.
- **W12. Moore-Walton area:** Create significant woodland, planting small and medium-scale woodlands. Restore hedges and plant hedgerow trees.
- W13. Lower Mersey Valley: As part of the Forest Park, create a new landscape structure and support woodland planting on Arpley Chord and Landfill site, on tipped and industrial land either side of the River Mersey from Fiddlers Ferry Power Station to Bank Quay, and joining to strategic green links and greenway network of the Transpennine Trail, St. Helens Canal, and the Mersey Valley. Retain and manage the existing mosaic of woodland, grassland and open water on Moore Nature Reserve. Ensure any new planting complements important open grassland habitat for ground-nesting birds in the area and maintains views of the estuary.
- **W14. Farmland at Penketh:** Plant woodland belts to partially screen Fiddlers Ferry Power Station and other unsightly views and manage existing woodland. Conserve, manage, and plant hedgerows and hedgerow trees. Plant trees and increase habitat diversity along Penketh Brook. Enhance recreational links with the Mersey Valley as part of the strategic green links and greenway network, along with the Transpennine Trail, St. Helens Canal, Sankey Valley Park, and Bold Forest Park.
- W15. Agricultural land at Norton Marsh and Moss Side Farm: This is a rare example of undisturbed open valley floor. Conserve the character by maintaining the medium-scale field structure and managing hedgerows and the estuary edge. Woodland planting is not appropriate.
- **W16. Mosslands to the south of the M62:** The mosslands around Risley and Rixton are of significant biodiversity and carbon storage importance and woodland planting is not appropriate on the SAC and SSSIs. Existing woodlands make an important contribution to the character of the wider area and should be managed. This area is of importance for farmland birds.



You can get involved and help to achieve this vision.

Find local woods to explore, become a supporter of the Forest, join a woodland community group, and see how your organisation can get involved:

merseyforest.org.uk

References and Notes

About The Mersey Forest and This Plan

- 1. From The Mersey Forest project monitoring data, 1991-2012
- 2. See note 1. Cumulative new woodland planting in The Mersey Forest compared to planting in England (from the time series data on new planting in England http://bit.ly/1e9LDjG), normalised to The Mersey Forest area (by dividing the hectares planted in England by the area of England, and multiplying by the area of The Mersey Forest).
- 3. Vision 21 (2010). Awareness Survey. Based on 1,121 telephone interviews. Interviewes were asked "Do you think that your local environment has improved in the last 10 years through the work of Mersey Forest, for example have you seen more trees, woodlands, hedgerows, ponds, wildflowers etc?".
- 4. Vision 21 (2010). Awareness Survey. Based on 1,121 telephone interviews. Of the total 1,121 interviewed, 863 (or 77% of all interviewees) have visited a named woodland in The Mersey Forest at some point. Of this 863 people, 690 (equivalent to 62% of all 1,121 people interviewed) visit at least once a year; the remaining 173 people (equivalent to 15% of all 1,121 people interviewed) visit less often than this.

- 5. From The Mersey Forest project monitoring data, 2009-2013, taking into account local authority partner contributions only. N.B. Different gearings may apply when taking into account different years or different partners' contributions.
- 6. The co-creation and consultation process is set out in an accompanying document, available at www.merseyforest.org.uk/plan
- 7. The Mersey Forest (2009). The Mersey Forest Delivery Plan. http://bit.ly/1dSdmFj
- 8. Department for Environment Food and Rural Affairs (Defra) (2013). Government Forestry and Woodlands Policy Statement. http://bit.ly/1doUX4x
- 9. Department for Communities and Local Government (2012). National Planning Policy Framework. http://bit.ly/1cjiosT
- 10. North West Green Infrastructure Think Tank (2008). North West Green Infrastructure Guide. http://bit.ly/156ivmi
- 11. Department for Communities and Local Government (2011). A plain English guide to the Localism Act. http://bit.ly/1fkSvsg; Campaign to Protect Rural England. Planning help. http://bit.ly/17lgdDX

Who

POLICY 1 - PARTNERSHIP WORKING

- 12. The Mersey Forest. Contact us. http://bit.ly/16SGnwS
- 13. See note 11

POLICY 2 - EMPOWERING COMMUNITIES

- 14. See note 8, page 17
- 15. Forest Research (2010). Benefits of green infrastructure. http://bit.ly/1cjqods
- 16. TEP (2006). The Mersey Forest Comparator Study. http://bit.ly/15zGQo2

POLICY 3 - ADVISING AND SUPPORTING LANDOWNERS

17. From The Mersey Forest project monitoring data, 2001-2013. This figure is likely to be an underestimate.

What

POLICY 4 - PLANTING AND DESIGN

- 18. See note 2
- 19. See note 1
- 20. Using ESRI data; the Defra data suggests that 49% of The Mersey Forest is urban, compared to 14% of England.
- 21. Northwest Regional Forestry Framework (2011). Our Future Canopy: A Forestry Manifesto for England's Northwest. http://bit.ly/1a1mvfN
- 22. Independent Panel on Forestry (2012). Final Report. http://bit.ly/15zH26D; Natural Environment White Paper (HM Government (2011). The Natural Choice: securing the value of nature. http://bit.ly/1dp484Q; Read et al (eds.)
- (2009). Combating climate change a role for UK forests. An assessment of the potential of the UK's trees and woodlands to mitigate and adapt to climate change. http://bit.ly/17tezvP all call for significant increases in woodland cover. Also Defra (2013) calls for woodland cover to increase to 12% by 2060; see note 8
- 23. Forestry Commission and Natural England. Woodland Potential Calculator. http://bit.ly/1dSl6r4
- 24. Based on assessments by The Mersey Forest team
- 25. Mapping of the green infrastructure types, functions, and needs has been carried out over the whole of The Mersey Forest. The needs mapping shows where green infrastructure

interventions (which include tree and woodland planting and management) can help to meet the identified needs for each function. See Green Infrastructure North West website http://bit.ly/1dt1dt0

- 26. Forestry Commission (2011). The UK Forestry Standard: The governments' approach to sustainable forestry. http://bit.ly/1dSleXp
- 27. Trees and Design Action Group (2012). Trees in the Townscape: A Guide for Decision Makers. http://bit.ly/17kQzRA
- 28. Vision 21 (2010). Awareness Survey. Based on 1,121 telephone interviews.
- 29. See note 1

POLICY 5 - LONG TERM MANAGEMENT

- 30. Using data from the National Forest Inventory (2010) plus data gathered through The Mersey Forest project monitoring
- 31. See note 30
- 32. See note 30

- 33. Independent Panel on Forestry (2012). Final Report. http://bit.ly/15zH26D; Defra (2013). See note 8.
- 34. Forestry Commission (1999). What is Continuous Cover Forestry? http://bit.ly/156uOiy
- 35. Woodland Trust (2011). Trees or Turf? Best value in managing urban green space. http://bit.ly/1dt3NyX; taking into account establishment, post-establishment and long term management.
- 36. See note 26
- 37. See note 27
- 38. UK Woodland Assurance Standard. http://bit.ly/17nYOsh
- 39. Forest Stewardship Council. http://bit.ly/12OgU6V
- 40. The Mersey Forest. News: St Helens council woodlands achieve international standard. http://bit.ly/14FWXk7

How

POLICY 6 - STRATEGIES, PLANS, POLICIES AND INITIATIVES

- 41. See note 9
- 42. See note 10
- 43. Green Infrastructure North West website.
- http://bit.ly/1dt1dt0
- 44. See note 27 45. See note 9
- POLICY 7 FUNDING 46. See note 5
- 47. Monetary donations by businesses wanting to demonstrate responsibility to the community and environment in which it operates.
- 48. Department for Communities and Local Government. Giving communities more power in planning local development. http://bit.ly/1a1oTTP; Planning Advisory Service. Community Infrastructure Levy. http://bit.ly/18zkjWa
- 49. Ecosystem Knowledge Network. What are the payments for ecosystem services? http://bit.ly/15iiWA1
- 50. The Mersey Forest. Our Consultation Services. http://bit.ly/14FXVwB
- 51. See note 7
- 52. See note 5
- 53. From The Mersey Forest project monitoring data. From 1994-1995 until the end of the financial year 2012-2013, £41,038,923 had been drawn in to deliver Community Forest outputs.

POLICY 8 - MONITORING AND EVALUATION

- 54. Department for Communities and Local Government (2013). Single Data List. http://bit.ly/17lnhjL
- 55. Defra (2013). New sustainable development indicators. http://bit.ly/14asl6y
- 56. See note 28; Vision21 (2006). Awareness Survey. Based on 1,104 telephone interviews.

- 57. BE Group (2008). Partnership Consultations: The Mersey Forest.
- 58. See note 16
- 59. e.g. Regeneris (2009). The Economic Contribution of The Mersey Forest's Objective One-Funded Investments. http://bit.ly/15zMoim
- 60. e.g. Green Streets in Ellesmere Port. http://bit.ly/192qdlm
- 61. See note 7
- 62. See note 16, page 65

POLICY 9 - RESEARCH, EVIDENCE AND MAPPING

- 63. The Royal Town Planning Institute. Liverpool Green Infrastructure Strategy: The Mersey Forest. Spatial strategies award commendation 2011. http://bit.ly/17kWUwv
- 64. See note 43
- 65. See note 9
- 66. Ridgers et al (2012). Encouraging play in the natural environment: a child-focused case study of Forest School. Children's Geographies, 10(1), 49-65. http://bit.ly/1fl1Wlk
- 67. RICS (2011). The Value of Mapping Green Infrastructure. http://bit.ly/192glaF
- 68. Through EU Interreg IVB GIFT-T! (Green Infrastructure for Tomorrow Together!) project. gift-t.eu
- 69. Through EU 7th Framework Programme CLUVA (Climate Change and Urban Vulnerability in Africa) project. cluva.eu
- 70. Local records centres: RECORD for Cheshire record-lrc.co.uk and BioBank for Merseyside http://bit.ly/15uzgOj
- 71. e.g. Forestry Commission. Chalara dieback of Ash. http://bit.ly/19PrZqs
- 72. e.g. The Woodland Trust. The Nature's Calendar survey. http://bit.ly/18mP9RN

POLICY 10 - COMMUNICATIONS

73. Average for 2008-2012 inclusive, as measured against purchasing equivalent advertising space.

74. The Mersey Forest. Visual Identity Guidelines. http://bit.ly/14FYvuz

75. The Mersey Forest. Little Book of Messages. http://bit.ly/15m5X9D

76. See note 28

Why

INTRODUCTION

77. See note 10

POLICY 11 - THE ECONOMY AND TOURISM

78. e.g. see note 15; Natural Economy North West project reports available on the Green Infrastructure North West website http://bit.ly/1dt1dt0; CABE Space (2005). Does Money Grow on Trees? http://bit.ly/1dSrezo; National Urban Forestry Unit (2005). Trees Matter! Bringing lasting benefits to people in towns. http://bit.ly/17HUxnE; UK National Ecosystem Assessment (2011). Synthesis of the Key Findings, page 7. http://bit.ly/14fy0h8

- 79. See note 59. This included Gross Value Added, social cost savings and other non-market wellbeing benefits over a 50 year period. The interventions valued included tree planting, land reclamation, woodland management, creation of access and recreational facilities, habitat improvements and management, community engagement, and forest business support. Values were ascribed to quality of place, recreation, tourism, products, health and wellbeing, carbon sequestration, biodiversity, and energy savings.
- 80. Forestry Commission (2005). Bold Colliery Community Woodland: District Valuer's Report on Property Values. http://bit.ly/15zPGSF
- 81. RIBA (2012). The way we live now: What people need and expect from their homes. A research report for the Royal Institute of British Architects. http://bit.ly/12Om3vS
- 82. Forestry Commission. Noise abatement. http://bit.ly/1dStk2e
- 83. CEH and Lancaster University. Trees and Sustainable Urban Air Quality. http://bit.ly/141JNQ1; Woodland Trust (2012). Urban Air Quality. http://bit.ly/1704Wki; Pugh et al (2012). Effectiveness of Green Infrastructure for Improvement of Air Quality in Urban Street Canyons. Environmental Science and Technology, 46, 7692–7699.
- 84. Liverpool City Region Local Enterprise Partnership. http://bit.ly/16WXla8
- 85. Cheshire and Warrington Local Enterprise Partnership. http://bit.ly/15mlcQ2
- 86. Green Infrastructure Valuation Toolkit. http://bit.ly/16WXAIm

POLICY 12 - WOODFUEL, TIMBER AND FOREST INDUSTRIES

- 87. Independent Panel on Forestry (2012). Final Report, page 8. http://bit.ly/17lpxtp
- 88. Suttie et al (2009). Potential of forest products and substitution for fossil fuels to contribute to mitigation. In Read et al (eds.) (2009). Combating climate change a role for UK forests. An assessment of the potential of the UK's trees and woodlands to mitigate and adapt to climate change. http://bit.ly/17tezvP

- 89. See note 88
- 90. Climate Change Act (2008). http://bit.ly/186JW1E; Department of Energy and Climate Change (2011). UK Renewable Energy Roadmap. http://bit.ly/1fljt2Y
- 91. See note 88
- 92. The Mersey Forest (2009). Biomass space heating for off-gas-grid SMEs in Cheshire and Warrington. Report for the Cheshire and Warrington Economic Alliance. http://bit.ly/17lrsOG
- 93. This is a ballpark figure, estimated by taking the total area of woodland in The Mersey Forest (11,241 ha) and multiplying by an assumed sustainable accumulation rate of 9m³/ha/yr for timber and biomass (different types of woodlands in different areas have different yield classes, e.g. pine forests in Sefton may be 12-13m³/ha/yr, whereas the lowest rate is 4m³/ha/yr; we assumed a rate of 6m³/ha/yr and added on an extra 3m³/ha/yr for biomass).
- 94. Renewable Heat Incentive calculator. Produced by The Mersey Forest in conjunction with CLASP. http://bit.ly/186KXGT
- 95. See note 26

POLICY 13 - WILDLIFE, BIODIVERSITY AND ECOSYSTEMS

- 96. UK National Ecosystem Assessment (2011). Ecosystem Services. http://bit.ly/HSTeY6
- 97. See note 43
- 98. Lawton et al (2010). Making Space for Nature: a review of England's wildlife sites and ecological network. Report to Defra. http://bit.ly/16X0sPg
- 99. HM Government (2011). The Natural Choice: securing the value of nature. http://bit.ly/17lsdH
- 100. Cheshire Region Biodiversity Partnership http://bit.ly/1dpyRyB; North Merseyside Biodiversity Action Plan http://bit.ly/16X13Ar
- 101. Woodland Trust. Ancient semi-natural woodland. http://bit.ly/1dSJ6dt
- 102. Spencer and Kirby (1992). An inventory of ancient woodland for England and Wales. Biological Conservation, 62, 77-93; 1.6% of England is covered by ancient semi-natural woodland and 1% by plantations on ancient woodlands (together this comprises the ancient woodland resource). 103. Using data from the National Inventory of Ancient Woodlands, maintained by Natural England. Within The Mersey Forest there are 510 ha (or 0.37%) of ancient semi-
- Woodlands, maintained by Natural England. Within The Mersey Forest there are 510 ha (or 0.37%) of ancient seminatural woodlands and 94 ha (or 0.07%) of plantations on ancient woodlands (together this comprises the ancient woodland resource).
- 104. The Mersey Forest. Cheshire bluebell recovery project. http://bit.ly/17lvaHT
- 105. The Mersey Forest. Buzzing Woolton volunteers protect tens of thousands of bumblebees. http://bit.ly/15morqE
- 106. Landlife (2008). Soil Inversion Works: breaking new

ground in creative conservation. http://bit.ly/18n6cDp. Landlife's website has information about creative conservation and wildflower mixes.

107. Defra (2011). Conservation designations for UK taxa. http://bit.ly/15iC0hJ

108. Red Squirrels Northern England. Conservation and Strongholds. http://bit.ly/1dSKTPO

109. Forestry Commission (2011). Forests and biodiversity. UK Forestry Standard Guidelines. http://bit.ly/18n6o5s

110. Merseyside Environmental Advisory Service (2011). Liverpool City Region Ecological Framework and Strategic Overview. http://bit.ly/1dpBm3Y

111. Cheshire West and Chester Council. The ECOnet Project. http://bit.ly/1fllLza

112. Cheshire Region Local Nature Partnership http://bit.ly/141XXRa; Liverpool City Region Local Nature Partnership http://bit.ly/15uzqOj

POLICY 14 - CLIMATE CHANGE

113. Rahman et al (2011). Effect of rooting conditions on the growth and cooling ability of *Pyrus calleryana*. Urban Forestry and Urban Greening, 10, 185-192. Cooling depends on species and care. The more densely canopied *Pyrus calleryana* provides twice as much cooling as the crab apple. Whereas trees in Amsterdam soil grow faster than those in ordinary pits and provide five times as much cooling.

114. The C-Flow model (version 6.6e) estimates that (over an 80 year period, based on *Quercus* Yield Class 6, and assuming 10% leakage) 1 hectare of woodland would sequester 435 tonnes CO₂ or 119 tonnes carbon.

115. Intergovernmental Panel on Climate Change (2007). Climate Change 2007: Synthesis Report. http://bit.ly/15iCGUd 116. UK Climate Projections (2009). North West England key findings. http://bit.ly/192v6uc

117. ClimateUK (2012). A Summary of Climate Change Risks for North West England: to coincide with the publication of the UK Climate Change Risk Assessment. http://bit.ly/156G1Qn

118. Community Forests Northwest (2011). Green Infrastructure to Combat Climate Change: A framework for action in Cheshire, Cumbria, Greater Manchester, Lancashire, and Merseyside. http://bit.ly/12Oqcin

119. Climate Change Northwest website. http://bit.ly/1fl7DpF

120. HM Government (2013). The National Adaptation Programme: making the country resilient to a changing climate. http://bit.ly/1dte26s

121. Read et al (2009). Combating climate change – a role for UK forests. An assessment of the potential of the UK's trees and woodlands to mitigate and adapt to climate change. http://bit.ly/17tezvP

122. Joseph Rowntree Foundation (2011). Climate change, justice and vulnerability. http://bit.ly/16STKqy

123. Public Health England (2013). Heatwave Plan for England 2013. Making the case: the impact of heat on health – now and in the future. http://bit.ly/1dtehhW

124. Stott et al (2004). Human contribution to the European heatwave of 2003. Nature, 432 (7017), 610-614.

125. Gill et al (2007). Adapting cities for climate change: the role of the green infrastructure. Built Environment, 33 (1), 115-133. This study was part of the Adaptation Strategies for Climate Change in Urban Environments (ASCCUE) project. http://bit.ly/14az1Sd

126. The results were generated using the STAR tools

(surface temperature and runoff tools for assessing the potential of green infrastructure in adapting urban areas to climate change), developed by The Mersey Forest and The University of Manchester in 2011 as part of the EU Interreg IVC GRaBS project. http://bit.ly/18mUTLm

127. See note 98

128. McEvoy et al (2006). Climate Change and the Visitor Economy: the challenges and opportunities for England's Northwest. http://bit.ly/15mbM7d

129. Nisbet et al (2004). A Guide to Using Woodland for Sediment Control. Forest Research. http://bit.ly/14G4IXI 130. Forestry Commission (2011). Forests and climate change. UK Forestry Standard Guidelines.

http://bit.ly/19PyCch
131. Through the EU Interreg IVB ForeStClim project. http://bit.ly/12Os4c4

132. Forestry Commission. UK woodland carbon code. http://bit.ly/156IAlc

POLICY 15 - FLOOD ALLEVIATION AND WATER MANAGEMENT

133. Figures supplied by the Environment Agency, August 2013, represent the total number of properties within Cheshire West and Chester, Halton, Knowsley, Liverpool, Sefton, St.Helens, and Warrington which are at risk of either river, tidal or surface water flooding (N.B. the figure may be a slight overestimate as The Mersey Forest does not cover the whole of Cheshire West and Chester). 38,000 properties are at risk from river or coastal flooding and 45,000 from surface water flooding (with 3,000 of these at risk from both river or coastal and surface water flooding).

134. See note 116

135. URS (2009). Economic impacts of increased flood risk associated with climate change in the North West. http://bit.ly/16WBOyj

136. Forestry Commission (2011). Forests and water: UK Forestry Standard Guidelines. http://bit.ly/1flb0g5

POLICY 16 - ACCESS, RECREATION AND SUSTAINABLE TRAVEL

137. Comment submitted as part of the consultation on The Mersey Forest Plan. Comments submitted using the online map can be seen and added to at http://bit.ly/17ld1tU
138. Due to data availability we made the following assumptions in constructing the 1991 map: (i) that all of 2012's accessible woodland that existed in 1991 were also accessible in 1991 (i.e. fewer woodlands may have been accessible in 1991 than we estimate); (ii) that no accessible woodland existed outside of the 1994 Mersey Forest boundary in 1991 (this means that the 1991 map outside of the marked 1994 boundary is not accurate, it also means the mapping is less accurate if there was any accessible woodland within 4km of the 2012 boundary); (iii) that the population distribution is the same between 1991 and 2008 (we used 2008 population estimates for both maps).

139. Woodland Trust (2012). Space for People: Targeting action for woodland access. http://bit.ly/15irneH

140. See note 83

141. See note 82

142. Mersey Transport Partnership and Landlife (2010). Wildflowers for Transport Projects. Local Transport Plan Merseyside. http://bit.ly/15mdxBg

143. Travelwise Merseyside website. http://bit.ly/15mdGo9

144. Discover The Mersey Forest website. http://bit.ly/1flbnY4

POLICY 17 - HEALTH AND WELLBEING

145. Brickfields summer family fun day, 2009.

http://bit.ly/15oyzA1

146. The Liverpool City-Region Health is Wealth Commission (2008). Health Is Wealth. http://bit.ly/14G7Su5

147. O'Brien et al (2010). Urban health and health inequalities and the role of urban forestry in Britain. Report to the Forestry Commission. http://bit.ly/16SXs9U

148. See note 83

149. Lovasi et al (2008). Children living in areas with more street trees have lower prevalence of asthma. Journal of Epidemiology and Community Health, 62(7), pp. 647.

150. Woodland Trust (2012). Urban Air Quality. http://bit.ly/15zZnQY

151. See note 147

152. Department of Health (2009). The Future Vision Coalition. http://bit.ly/19PBC8t

153. The Sainsbury Centre for Mental Health (2003) Policy Paper 3: The Economic and Social Costs of Mental Illness. http://bit.ly/18mY1Xs

154. Layard et al (2007). Cost-Benefit Analysis of Psychological Therapy. London School of Economics and Political Science. http://bit.ly/1flcA11

155. The Marmot Review (2010). Fair Society, Healthy Lives. Strategic Review of Health Inequalities in England Post-2010. marmotreview.org

156. NHS National Institute for Clinical Excellence (2008). Promoting and creating built or natural environments that encourage and support physical activity. http://bit.ly/192odca

157. Champs - P-ublic health collaborative service website. http://bit.ly/192ofAN

158. Public Health England (2013). Heatwave Plan for England 2013. http://bit.ly/16WHBUp

159. The Mersey Forest. Access to nature. http://bit.ly/16SY2Vp

160. New Economics Foundation (2008). Five ways to wellbeing. A report presented to the Foresight Project on communicating the evidence base for improving people's well-being, http://bit.ly/120B4hb

161. See note 66

162. See note 150

163. See note 149

POLICY 18 - NATURAL PLAY AND EDUCATION

164. Rickinson et al (2004). A Review of Research on Childhood Learning. http://bit.ly/1bGkykX

165. See note 66

166. Bixler et al (2002). Environmental Socialization: Quantitative Tests of the Childhood Play Hypothesis. Environment and Behavior, 34 (6), 795-818.

167. National Trust (2012). Natural Childhood.

http://bit.ly/192qtjF

168. See note 17

169. See note 66

POLICY 19 - LIFE-LONG LEARNING, TRAINING, SKILLS

170. Using data from Office for National Statistics – Business Register and Employment Survey 2010. Nomis: official labour market statistics. http://bit.ly/12OBdkN

171. See note 137

172. See note 160

173. See note 170

POLICY 20 - CULTURE, HERITAGE AND LANDSCAPE

174. Flickr image of the Allerton Oak

http://bit.ly/16T0QSm and Wikipedia article on Calderstones Park http://bit.ly/1dptoli

175. Harrison (1997). Forests: The Shadow of Civilisation, pages 7-8. Cited in: Carey (2012). The Tree: Meaning and Myth.

176. See note 87

177. The Countryside Agency and Scottish Natural Heritage (2002). Landscape Character Assessment: Guidance for England and Scotland. http://bit.ly/17llygd

178. See note 102

179. See note 103

180. Forestry Commission (2011). Forests and historic environment. UK Forestry Standard Guidelines.

http://bit.ly/14aHbKo

181. Forestry Commission (2011). Forests and landscape. UK Forestry Standard Guidelines. http://bit.ly/1cjLng1

182. European Landscape Convention. http://bit.ly/1flgpE1

183. Natural England. Natural character area, North West. http://bit.ly/17lmeSQ

184. Mersey Forest Team and Land Use Consultants (1993). Mersey Forest Landscape Assessment. http://bit.ly/18zkBwj

185. The Mersey Forest. Take a Bough: Furniture from the urban forest. http://bit.ly/14aHFjG

186. See note 3

Where

187. See note 9























The Mersey Forest Plan, 2014

mail@merseyforest.org.uk 01925 816217 www.merseyforest.org.uk





