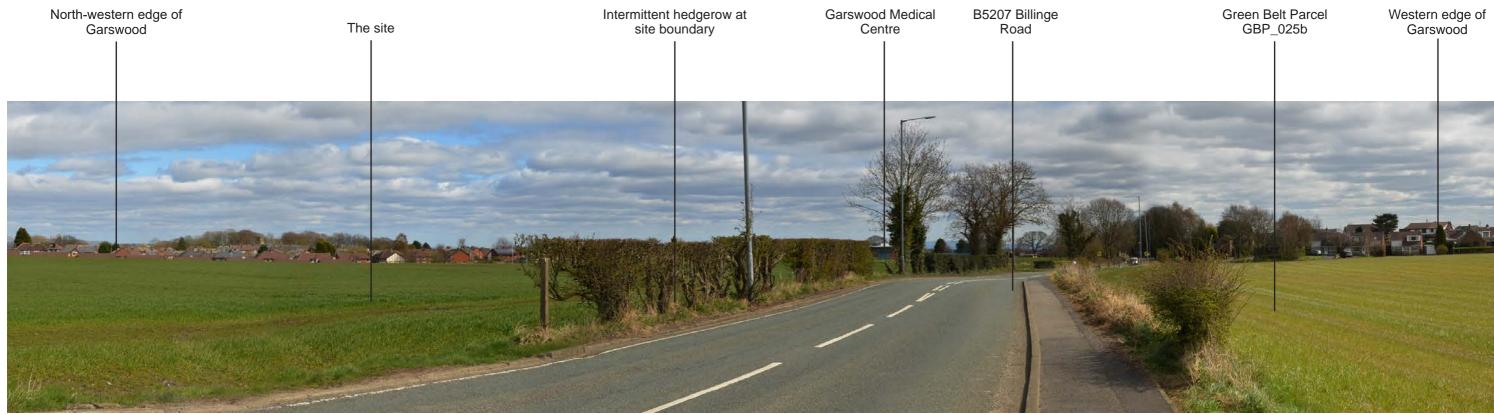


Photograph 7 - Looking west along the B5207 Billinge Road, from the crossroads with Garswood Road.




Photograph 8 continued







Photograph 9 - looking south-west from footpath 41 as it ascends Gladden Hey Brow



Photograph 10 - view south from footpath 41 at the top of Gladden Hey Brow





Photograph 9 continued



Photograph 10 continued






Photograph 11 - View from Garswood Road as it decends Gladden Hey Brow



Photograph 12 - Looking east from footpath 936, to the west of the site.





Photograph 13 - View east from frootpath 93, to the east of Billinge. The site is screened from view.



Photograph 14 - Looking east towards Garswood from footpath 86, on the high ground to the south of Barton Clough and north-west of Tatlock's Hillock.





Photograph 15 - Looking south-east from Shelterbelt on hill to the east of Maddox Farm, on footpath 86. There are glimpses of the site from sections of the path. The site forms a small part of the wider view.



Photograph 18 - View east from the top of Weathercock Hill.

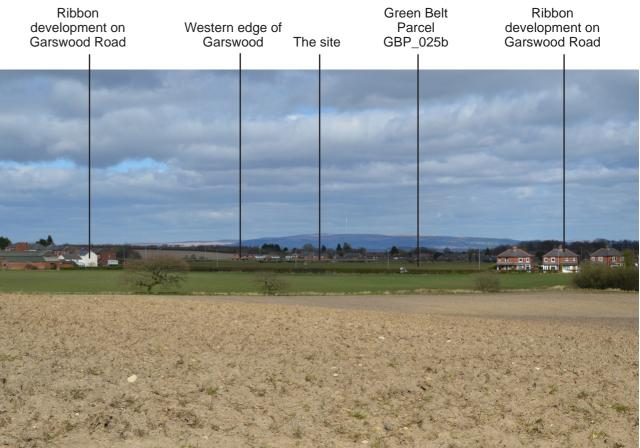


Photograph 16 - View south from footpath 58. No views of the site are possible.



Photograph 18 continued

Photograph 17 - Looking north-east from footpath 929 on the ascent up Weathercock Hill. The site is located beyond Green Belt Parcel GBP_025b within the view.



Gladden Hey Farm

